#### GENOA CHARTER TOWNSHIP PLANNING COMMISSION PUBLIC HEARING FEBRUARY 14, 2022 6:30 P.M. AGENDA

#### **CALL TO ORDER:**

PLEDGE OF ALLEGIANCE:

**APPROVAL OF AGENDA:** 

<u>CALL TO THE PUBLIC: (Note: The Board reserves the right to not begin new business after 10:00 p.m.)</u>

**OPEN PUBLIC HEARING # 1**...Consideration of a special use application, environmental impact assessment and site plan for an expansion of an existing automobile dealership to expand a parking/vehicle storage lot located at 7100 Grand River Avenue, southeast corner of Grand River Avenue and Hubert Drive. The request is petitioned by Joshua Tauriainen.

- A. Recommendation of a Special Use Application
- B. Recommendation of an Environmental Impact Assessment (1-18-22)
- C. Recommendation of a Site Plan (1-3-22)

**OPEN PUBLIC HEARING #2...** Request to postpone to March 14, 2022 consideration of a special use application, environmental impact assessment and site plan for a proposed 3,750 sq. ft. office building with outdoor storage located at 1247 Fendt Drive, north of Grand Oaks Drive. The request is petitioned by Al Halliday, A & J Cartage.

**OPEN PUBLIC HEARING #3**...Consideration of a sketch plan application and sketch plan for a proposed 10,920 sq. ft. storage building at Wonderland Marine West located at 5796 E. Grand River Avenue, south side of E. Grand River, west of Dorr Road. The request is petitioned by Wonderland Marine West, Inc.

A. Disposition of Sketch Plan (12-28-21)

**OPEN PUBLIC HEARING #4...**Consideration of a request for an extension to a previously approved Impact Assessment and Site Plan for Misty Meadows Drive private road located on the west side of S. Latson Road, south of Crooked Lake Road. The request is petitioned by GFG Investments Properties.

A. Disposition of Site Plan Extension.

#### ADMINISTRATIVE BUSINESS:

- Staff Report
- Annual Report
- Approval of January 10, 2022 Planning Commission meeting minutes
- Member discussion
- Adjournment



# GENOA CHARTER TOWNSHIP Application for Site Plan Review

## TO THE GENOA TOWNSHIP PLANNING COMMISSION AND TOWNSHIP BOARD:

APPLICANT NAME & ADDRESS: JOSHUA TRURIAINEN 25678 ISLAND LAKE DR NOVI, 48374  If applicant is not the owner, a letter of Authorization from Property Owner is needed.
OWNER'S NAME & ADDRESS: JOSHUA TAURIAINEN 25678 ISLAND LAKE DR. NOVI, MI 48374
SITE ADDRESS: 7100 GRAND RIVER, BRIGHTON 48HY PARCEL #(s):
APPLICANT PHONE: (248) 245-3656 OWNER PHONE: (248) 245-3656
OWNER EMAIL: JOSHUAT \$5\$5 @ GMAIL. COM
LOCATION AND BRIEF DESCRIPTION OF SITE: 7100 GRAND RIVER, ADJACENT
TO EXISTING BUSINESS, CUPLENTLY RAW LAND.
BRIEF STATEMENT OF PROPOSED USE: IMPROVEMENT WILL BE TO
PARKING LOT FOR EMPLOYEE PARKING AND THE
STORAGE OF INVENTORY
THE FOLLOWING BUILDINGS ARE PROPOSED: NO BUILDINGS TO BE
CONTPUCTED - JUST PARKING LOT. REQUESTINGAN
ALOWANCE TO PARK ON THE LAND PRIOR TO FINAL INSTALL OF
ASPHALT; FINAL ASPHALT WILL BE COMPLETED AFTER FROST LAWS LIFT.
I HEREBY CERTIFY THAT ALL INFORMATION AND DATA ATTACHED TO AND MADE PART OF THIS APPLICATION IS TRUE AND ACCURATE TO THE BEST OF MY KNOWLEDGE AND BELIEF.
BY:
ADDRESS: 25678 ISLAND LAKE RD. NOVI, MI 48374

Contact Information - Rev	riew Letters and Correspondence shall be forw	varded to the following:
1.) MARK SHAMOUN Name	of 52 CONSTRUCTION MANAGE Business Affiliation	MENT at M SHAMOUN (2) YAHOO, COM E-mail Address
	FEE EXCEEDANCE AGREEME	NT
will be required to pay the a fee payment will be required	view fee schedule, all site plans are allocated to meeting. If additional reviews or meetings actual incurred costs for the additional reviews deconcurrent with submittal to the Township For and full understanding of this policy.	are necessary, the applicant  If applicable, additional review

SIGNATURE: 11/8/2021

PRINT NAME: JUSHUA TRUJUHINEN PHONE: (248) 245-3656.

Page 2 of 9



# **GENOA CHARTER TOWNSHIP Special Land Use Application**

This application **must** be accompanied by a site plan review application and the associated submittal requirements. (The Zoning Official may allow a less detailed sketch plan for a change in use.)

APPLICANT NAME & ADDRESS: Mark Shamoun 450 Submit a letter of Authorization from Property Owner if	
APPLICANT PHONE: ( 248 ) 225-3939	EMAIL: mshamoun@yahoo.com
OWNER NAME & ADDRESS: Ray Shamoun 8065 Lo	cklin Commerce Mi
SITE ADDRESS: 7100 Grand River Brighton Mi	PARCEL #(s): ID#4711-13-100-039
OWNER PHONE: <u>248</u> )231-2147	EMAIL: rayshamoun@hotmail.com
Location and brief description of site and surroundings: Located at 7100 grand river behind the Brighton Motors car de	alership. Undeveloped land approximatley 2 acres
Proposed Use: The applicant is in need of additional parking for the dealership	
The parcels can be combined or kept seperated upon re	comendation of the township.
Describe how your request meets the Zoning Ordinance	General Review Standards (section 19.03):
a. Describe how the use will be compatible and in accor Genoa Township Comprehensive Plan and subarea pl zoning district in which the use is proposed.	dance with the goals, objectives, and policies of the ans, and will promote the Statement of Purpose of the
This parcel is currently zoned commercial. Additional parking v	vould be little to no impact on the surronding areas
<ul> <li>b. Describe how the use will be designed, constructed, o significantly alter, the existing or intended character o</li> <li>A paved parking lot with storm management and landscaping w</li> </ul>	of the general vicinity.
<ul> <li>How will the use be served adequately by essential pu police and fire protection, drainage structures, water a</li> </ul>	ablic facilities and services such as highways, streets, and sewage facilities, refuse disposal and schools?
There will be little to no additional public services needed	l

environment, public l	nealth, safety, or welfare by reason of excellent, or other such nuisance? If so, how	essive production of traffic, noise, vibration.
There will not be any imp	pacts.	
e. Does the use have spe If so, describe how th	ecific criteria as listed in the Zoning Ordine criteria are met.	nance (sections 3.03.02, 7.02.02, & 8.02.02)?
unknown		
THIS APPLICATION A I AGREE TO DESIGN, BUILDINGS, STRUCTI ACCORDANCE WITH	RE TRUE AND ACCURATE TO THE I CONSTRUCT AND OPERATE, AND M JRES, AND FACILITIES WHICH ARE THE STATED REQUIREMENTS OF T	A ATTACHED TO AND MADE PART OF BEST OF MY KNOWLEDGE AND BELIEF MAINTAIN THESE PREMISES AND THE GOVERNED BY THIS PERMIT IN HE GENOA TOWNSHIP ZONING EGUARDS AS MAY BE MADE A PART OF
APPLICATION FOR TH	Mark Shamoun PROPERTY OF PROPERTIES DESCR IIS SPECIAL LAND USE PERMIT.	STATES THAT THEY ARE THE IBED ABOVE AND MAKES
BY: Mark Shamoun		
ADDRESS: 4505 Forest	Edge West Bloomfield Mi 48323	
Contact Information - Rev	iew Letters and Correspondence shall be	forwarded to the following:
Mark Shamoun	ofS2 Construction Management	at mshamoun@yahoo.com
Jame	Business Affiliation	Email
	FEE EXCEEDANCE AGREEM	IENT
<ol> <li>Planning Commission mequired to pay the actual in ayment will be required co</li> </ol>	view fee schedule, all site plans are allocal eeting. If additional reviews or meetings curred costs for the additional reviews. It is neutrent with submittal to the Township I understanding of this policy.	are necessary, the applicant will be fapplicable, additional review fee
IGNATURE: // 16	WLVIW	DATE: 1-27-2021
RINT NAME: Mark Shame	pun PHONE: 24	8-225-3939



February 8, 2022

Planning Commission Genoa Township 2911 Dorr Road Brighton, Michigan 48116

<b>Attention:</b>	Kelly Van Marter, AICP
	Planning Director and Assistant Township Manager
Subject:	Brighton Motors – Special Land Use and Site Plan Review #2
<b>Location:</b>	7100 Grand River Avenue – southeast corner of Grand River and Hubert Drive
<b>Zoning:</b>	GCD General Commercial District

#### Dear Commissioners:

At the Township's request, we have reviewed the revised submittal from Brighton Motors for an expansion of their operation onto the adjacent property south of the existing development (plans dated 1/12/22).

#### A. Summary

- 1. The special land use standards of Section 19.03 are generally met, though the applicant must address any comments raised by the Township Engineer and/or the Brighton Area Fire Authority. Additionally, given the request for a major amendment to an existing special land use and the history of Ordinance violations at this site, we suggest the applicant familiarize themselves with past special land use and site plan approvals, and provide the Township with an assurance that they will maintain their expanded operation in accordance with past approvals (as well as any conditions applied to the current request, if approved).
- 2. Most of the use conditions of Section 7.02.02(c) are met; however, the applicant must combine the two parcels, and required buffer zones must be provided (or an alternative buffer authorized by the Planning Commission).
- 3. Section 14.06.07 requires looped striping for parking spaces.
- 4. Planning Commission may approve a 4-foot landscaped berm in lieu of a full Buffer Zone A along the southerly lot line.
- 5. The landscape plan is deficient in terms of shrub plantings around the detention pond, though excess trees are provided.
- 6. Any existing landscaping in poor condition should be replaced as part of this project.

#### B. Proposal/Process

The applicant proposes an expansion of the existing automobile dealership, which requires special land use approval in accordance with Sections 7.02 and 19.06 of the Township Zoning Ordinance. The use conditions of Section 7.02.02(c) also apply to the request.

The proposal entails an expanded parking/vehicle storage lot, as well as associated site improvements (stormwater, landscaping, lighting, etc.).

The application forms note that the development area is a separate parcel under common ownership with the existing dealership property. If the project is approved, the parcels must be combined.

Procedurally, the Planning Commission is to review the special land use, site plan, and Environmental Impact Assessment, and put forth a recommendation on each to the Township Board following a public hearing.

www.safebuilt.com 6



Aerial view of site and surroundings (looking north)

#### C. Special Land Use Review

Section 19.03 of the Zoning Ordinance identifies the review criteria for Special Land Use applications as follows:

1. Master Plan. The Township Master Plan identifies the subject site as General Commercial, which is intended for businesses that "serve the requirements of the community at large including Genoa Township, Howell, Brighton, and pass-by traffic along Grand River Avenue." This land use category also references outdoor storage.

The nature and location of the existing business and the proposed expansion, generally reflect the planned character of this area/land use category.

**2. Compatibility.** Properties fronting Grand River include a variety of commercial, office, and service uses, while the area to the south contains single-family residences.

The primary concern under this criterion is related to the potential impacts upon the residential uses south of the site.

In this instance, traffic concerns should be mitigated since there is no new vehicular access to/from Hubert Drive, and the development will retain use of the existing driveways.

Section 7.02.02(c) includes buffer zone requirements to help protect these residences from adverse impact. Provided these conditions are met, the proposal is generally expected to be compatible with the surrounding area.

**3. Public Facilities and Services.** Given that the site fronts Grand River and is developed, we anticipate that necessary public facilities and services are already in place.

However, the applicant must address any comments provided by the Township Engineer and/or Brighton Area Fire Authority related to this criterion.

**4. Impacts.** The use conditions of Section 7.02.02(c) are intended to limit impacts of the proposal upon the site and surrounding properties.

Genoa Township Planning Commission **Brighton Motors**Special Land Use and Site Plan Review #2
Page 3

Similar to comments above, provided these conditions are met, surrounding properties are not expected to be adversely impacted by the proposal.

**5. Mitigation.** If further concerns arise as part of the review process, the Township may require additional efforts to mitigate potential adverse impacts.

As an additional piece of information for the Commission's consideration, the existing development has a history of zoning violations, which are not limited to the current owner/applicant. The current request has been submitted in an effort to mitigate many of these past issues.

Given the request for a major amendment to an existing special land use, we suggest the applicant familiarize themselves with past special land use and site plan approvals, and provide the Township with an assurance that they will maintain their expanded operation in accordance with past approvals (as well as any conditions applied to the current request, if approved).

#### D. Use Conditions

Automobile dealerships are subject to the use conditions of Section 7.02.02(c), as follows:

1. Sale space for used mobile homes, recreational vehicles and boats may only be carried on in conjunction with a regularly authorized new mobile home, recreational vehicle or boat sales dealership on the same parcel of land.

The development site is adjacent to the existing business. As previously noted, the two parcels under common ownership must combined as part of this project.

2. All outdoor storage areas shall be paved with a permanent, durable and dustless surface and shall be graded and drained to dispose storm water without negatively impact adjacent property. The Township Board, following a recommendation of the Planning Commission and the Township Engineer, may approve a gravel surface for all or part of the display or storage area for low intensity activities, upon a finding that neighboring properties and the environment will not be negatively impacted.

The development area, which is for parking/vehicle storage, will be paved as part of this project.

3. No storage or display of vehicles shall be permitted in any landscape greenbelt area, provided the Township may permit a display pod for an automobile within the greenbelt area where it is integrated into the landscape design.

The site plan does not depict any vehicle storage within these areas.

4. The site shall include a building of at least five hundred (500) feet of gross floor area for office use in conjunction with the use.

The notes on Sheet SP-2 indicate that the existing building contains 6,000 square feet of floor area.

5. All loading and truck maneuvering shall be accommodated on-site.

The development area includes a vehicular connection to the existing developed site, and does not provide direct access to/from Hubert Drive.

Genoa Township Planning Commission **Brighton Motors** Special Land Use and Site Plan Review #2 Page 4

6. All outdoor storage area property lines adjacent to a residential district shall provide a buffer zone A as described in Section 12.02. A buffer zone B shall be provided on all other sides. The Planning Commission may approve a six (6) foot high screen wall or fence, or a four (4) foot high landscaped berm as an alternative.

A Buffer Zone A is required along the southerly lot line, while a Buffer Zone B is required along the easterly lot line.

The revised site plan provides sufficient width for a Buffer Zone B along the east side; however, it remains deficient along the southerly lot line (20' provided; 50' required).

The cover letter included with the revised submittal states that "a variance will be requested for the residential neighboring property." However, this is not a variance situation.

The Planning Commission has authority over landscaping/screening. In lieu of a full Buffer Zone A, the applicant may request Commission approval of a 6-foot screen wall/fence, or 4-foot landscaped berm as an alternative. (A 4-foot berm is proposed, as noted in our review of the landscape plan below.)

#### E. Site Plan Review

**1. Dimensional Requirements.** Given the nature of the proposal, the only GCD dimensional requirements that apply are parking lot setbacks and impervious surface lot coverage.

Front, side and rear parking setbacks are met, while the northerly setback will not apply upon completion of the parcel combination.

The revised submittal notes an impervious surface lot coverage ratio of 52%, though based on the calculations provided, it appears to be 68%. Regardless, the proposal is within the 75% limitation allowed in the GCD.

2. **Pedestrian Circulation.** There is an existing public sidewalk along Grand River.

Per Section 12.05 and the Township's Pathway Plan, neither a walk nor path is required along Hubert Drive.

**3. Vehicular Circulation.** The development area will be accessed by a driveway connection through the existing operation. As previously noted, new access to/from Hubert Drive is not proposed.

The proposed layout is suitable for two-way travel throughout.

The applicant must address any comments provided by the Township Engineer and/or the Brighton Area Fire Authority with respect to vehicular circulation.

**4. Parking.** The submittal notes that the primary purpose for the proposal is to store vehicles in the applicant's inventory, though some of the spaces are intended for employee parking.

As such, we do not believe the maximum parking standard of Section 14.02.06 applies. However, the layout and design are subject to the remaining standards of Article 14.

The lot itself provides the dimensions, paving, and curbing required by Article 14; however, Section 14.06.07 requires looped striping.

**5. Landscaping.** The revised landscape plan has been reviewed for compliance with the standards of Section 12.02, as shown in the following table:

Standard	Required	Proposed	Notes
Front yard	20' width	20' width	In compliance
greenbelt (project	8 canopy trees	9 canopy trees	_
area only)		30 shrubs	
Buffer Zone "A"	50' width	20' width	PC may allow 4'
(south)	14 canopy trees	12 canopy trees	landscaped berm in lieu of
	28 evergreen trees	12 evergreen trees	full Buffer Zone A
	56 shrubs	58 shrubs	
	6' wall OR 4' berm	4' berm	
Buffer Zone "B"	20' width	20' width	In compliance
(east)	11 canopy trees	11 canopy trees	_
	11 evergreen trees	11 evergreen trees	
	43 shrubs	57 shrubs	
	6' wall OR 3' berm	4' berm	
Detention Pond	7 trees	10 evergreen trees	Deficient by:
	72 shrubs	6 deciduous trees	- 15 shrubs
		57 shrubs	

The following discrepancies between the landscape plan and plant materials table need to be corrected for consistency: Little Leaf Linden (8 noted; 10 depicted), Medora Juniper (82 noted; 101 depicted), and Anthony Waterer Spirea (92 noted; 92 depicted).

Lastly, any existing landscaping in poor condition should be replaced as part of this project.

**6. Exterior Lighting.** The revised submittal includes a full lighting plan.

The plan depicts 7 new light poles (2 of which have double fixtures) with a fixture mounting height of 20 feet.

Fixture details note the use of downward directed, shielded LED fixtures.

The photometric plan identifies a maximum on-site intensity of 6.7 footcandles, with limited spillover (0.1 to the east and 0.2 to the south).

The pole height, fixture type, and lighting intensities all comply with the standards of Section 12.03.

**7. Impact Assessment.** In summary, the Assessment notes that the proposed project is not expected to have an adverse impact upon natural features or public services/utilities.

Should you have any questions concerning this matter, please do not hesitate to contact our office.

Respectfully, **SAFEBUILT** 

Brian V. Borden, AICP Michigan Planning Manager



February 9, 2022

Ms. Kelly Van Marter Genoa Township 2911 Dorr Road Brighton, MI 48116

Re: Brighton Motors Parking Lot Site Plan Review No. 2

Dear Ms. Van Marter:

Tetra Tech conducted a second review of the proposed Brighton Motors Parking Lot Addition site plan last dated January 03, 2022. The plans were completed by AiD Engineering Services and Futuristic Design Consultant on behalf of MLC Motor Cars. The site is on a vacant 2-acre parcel located on the east side of Hubert Road, just west of Harte Drive. The Petitioner is proposing a parking lot that will connect to the existing parking lot on the parcel to the north.

#### **GENERAL**

- 1. Sheet C-1 includes a cross section for a concrete driveway, yet no concrete drive is shown on the plans. The site plan should show where this cross section applies.
- 2. A detail needs to be provided for the proposed concrete curb. Genoa Township requires parking lots to have concrete curb and gutter, and any proposed curb and gutter should match Genoa Township's Engineering Standards.
- 3. The existing 4-inch sanitary force main that runs along the east side of Hubert Road is shown on sheet SP-1, but not on any other sheets. The existing force main should be shown on the proposed site plan and on the site engineering plan. The force main plans are attached for reference.

#### DRAINAGE AND GRADING

- 1. The Petitioner has provided storm sewer calculations, but not all required information is provided. The proposed storm sewer calculations do not include the hydraulic grade line of the proposed system. The proposed pipe slopes do not match the provided invert elevations. With the provided pipe invert elevations, the pipes are below the required minimum slope of 0.32%. The provided calculations should be reviewed to ensure they match the requirements of the Township and Drain Commissioner. The Livingston County Drain Commissioner is in the process of updating their design standards, and the proposed storm improvements should meet those standards. The draft standards are provided separately for reference.
- 2. The Livingston County Drain Commissioner's updated design standards include changes to the required detention basin volume. The proposed detention basin should be designed to meet their new standard which is provided separately for reference.
- 3. Detention basins require a sediment forebay.
- 4. The outlet structure design calculations should be provided.

Ms. Kelly Van Marter Re: Brighton Motors Parking Lot Site Plan Review No. 2 February 9, 2022 Page 2

5. Detail should be provided on proposed catch basin design. Proposed catch basins should match Genoa Township's Engineering Standards.

We suggest the Petitioner revise the site plan to address the above comments prior to approval. Please call or email if you have any questions.

Sincerely,

Gary J. Markstrom, P.E.

Vice President


Attachment

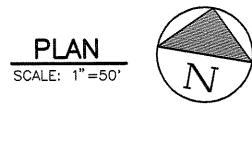
Shelby Byrne

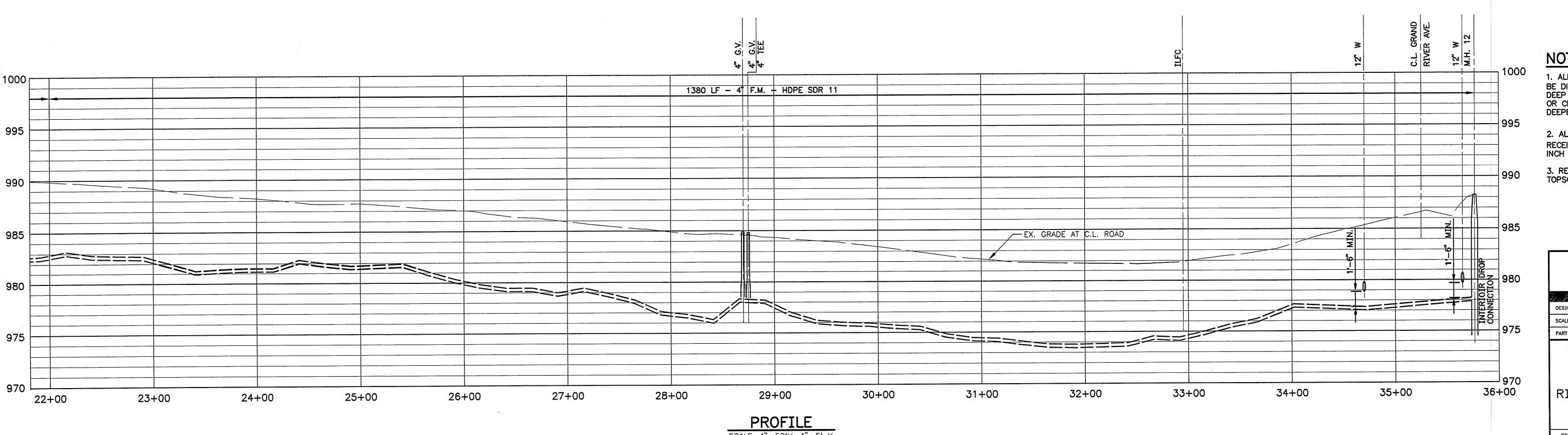
Project Engineer

REV	DESCRIPTION	BY	DATE	CHK'D
	ISSUED FOR BIDS		02/2000	
	CONFORMING TO CONSTRUCTION RECORDS	JBD	12/2001	DCM
$\triangle$				









# NOTES:

1. ALL FORCE MAIN & SERVICE LATERALS TO BE DIRECTIONAL DRILLED A MINIMUM OF 5.5' DEEP TO TOP OF PIPE FROM EXISTING GRADE OR CENTER LINE OF ROAD, WHICH EVER IS DEEPER.

2. ALL LOTS MARKED WITH A "A" HAVE RECEIVED A GRINDER PUMP AND A 1 1/2 INCH DIA. SERVICE LATERAL.

3. RESTORE ALL DISTURBED AREAS WITH TOPSOIL, SEED AND MULCH.

MCNAMEE FIRST-CHOICE FIRM SINCE 1914

MCNAMEE, PORTER & SEELEY, INC. CHECKED J. MARKSTROM DESIGNED K. FERN CADD DATE 11-27-01 SHG 11 SCALE AS NOTED PART /MPS/0144/35331/B/SITE-FM3.DWG

GENOA TOWNSHIP, MICHIGAN LIVINGSTON COUNTY DEPT. OF PUBLIC WORKS LAKE EDGEWOOD WEST SANITARY SEWER IMPROVEMENTS

RINK DRIVE & HUBERT RD. PLAN & PROFILE STA. 22+00 TO 36+00

DIVISION 0144.353-S-2

## **BRIGHTON AREA FIRE AUTHORITY**



615 W. Grand River Ave. Brighton, MI 48116 o: 810-229-6640 f: 810-229-1619

February 4, 2022

Kelly VanMarter Genoa Township 2911 Dorr Road Brighton, MI 48116

RE: Brighton Motors Parking Lot

7100 Grand River Genoa Twp., MI

Dear Kelly:

The Brighton Area Fire Department has reviewed the above-mentioned site plan. The plans were received for review on January 21, 2022 and the drawings are dated October 15, 2021 with latest revisions dated January 3, 2022. The project is based on the proposed redevelopment of an existing vacant parcel into additional vehicle parking for an existing automobile dealership The plan review is based on the requirements of the International Fire Code (IFC) 2021 edition. **Previous comments that have been revised, have been removed from this letter.** 

 Two-way emergency vehicle access roads shall be a minimum of 26-feet wide. Access roads shall be constructed to be capable of supporting the imposed load of fire apparatus weighing at least 84,000 pounds. (The entrance to the new lot has been widened to 26-feet as required, however, the main drive widths have not been revised to accommodate the minimum width requirement. This includes the center drive, the southern drive, and the easternmost drive. The easternmost drive shall be signed as a fire lane every 50-feet along the curb line.)

> IFC D 102.1 IFC D 103.6

If you have any questions about the comments on this plan review please contact me at 810-229-6640.

Cordially,

Rick Boisvert, CFPS Fire Marshal

cc:Amy Ruthig amv@aenoa.ora



2911 Dorr Road

Brighton, MI 48116 810.227.5225

810.227.3420 fax

genoa.org

# NOTICE OF PUBLIC HEARING – FEBRUARY 14, 2022 (SPECIAL USE)

January 28, 2022

To Whom It May Concern:

Please be advised that the Planning Commission of Genoa Charter Township will conduct a public hearing on **Monday, February 14, 2022 commencing at 6:30 p.m**. As required by state law, you are receiving this notice because you have been identified as an owner or occupant of real property within 300 feet of the subject parcels.

The property in question is located at 7100 Grand River Avenue, on the southeast corner of Grand River Avenue and Hubert Drive. The applicant is requesting a special land use permit to expand a parking/vehicle storage lot for an existing automobile dealership. The request is petitioned by Joshua Tauriainen.

You are invited to attend this hearing. Members of the public will be able to speak during the public hearing portions of the meeting. If, prior to the meeting, members of the public have certain questions or wish to provide input on any business that will be addressed at the meeting then such persons may contact the Planning Commissioners through Kelly VanMarter, Township Community Development Director by email to Kelly@genoa.org, or by mail at 2911 Dorr Road, Brighton, Michigan 48116.

Genoa Charter Township will provide necessary reasonable auxiliary aids and services to individuals with disabilities at the meeting/hearing upon seven (7) days' notice to the Township. Individuals with disabilities requiring auxiliary aids or services should contact the Township in writing or by calling at (810) 227-5225.

SUPERVISOR

Bill Rogers

CLERK

Paulette A. Skolarus

**TREASURER** 

Robin L. Hunt

**TRUSTEES** 

Jean W. Ledford H. James Mortensen Terry Croft Diana Lowe

MANAGER

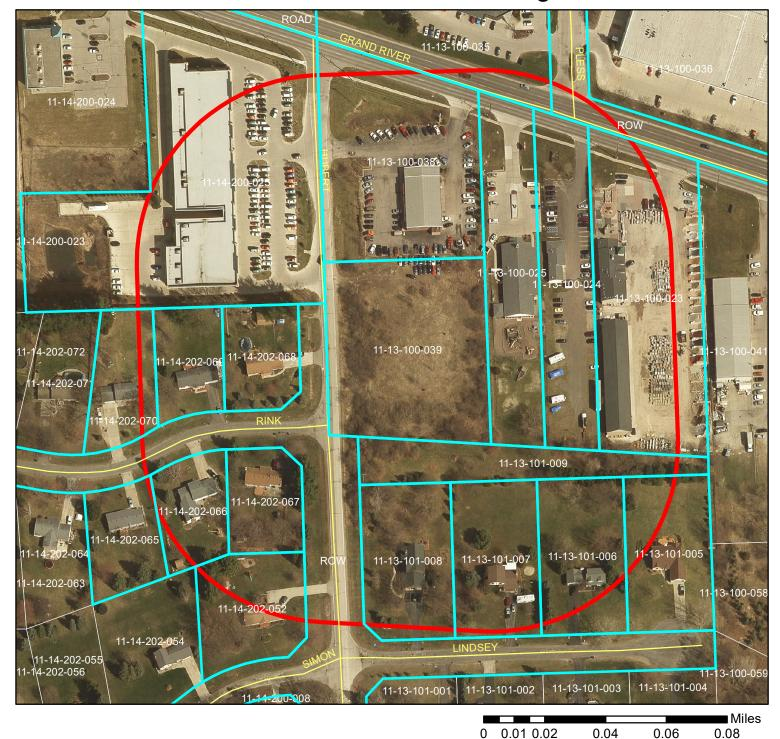
Michael C. Archinal

Kelly VanMarter,

Sincerely

Assistant Township Manager / Community Development Director

## 300 Foot Buffer for Noticing



Special Use Application: Brighton Motors Parking

Address: 7100 Grand River

Parcel: 4711-13-100-039

Meeting Date: February 14, 2022





### Environmental Assessment

### For

Brighton Motors 7100 Grand River Brighton, MI 48114

Proposed raw land improvement project

Josh Tauriainen – Owner (248) 245-3656

Mark Shamoun – Project Lead (248) 225-3939

#### **Table of Contents**

- I. Project Description Purpose and Need
- II. Primary Beneficiaries and Related Activities
- III. Description of the Project Area
- IV. Environmental Impacts Resource Criteria
  - 1. Surface Water, Water Supply Quality, Groundwater, and Storm Water
  - 2. General Land Use
  - 3. Energy

#### I. PROPOSED PROJECT DESCRIPTION PURPOSE AND NEED

- This project would propose the improvement of the current raw land located at 7100 Grand River to a fully buffered and engineered parking lot for the use of storing additional inventory and provide employee parking.
- The need for this project is paramount for the success of the current business operating at 7100 Grand River to address the current lack of parking for customers, employees and inventory. This improvement would allow the business to continue operating and maintain a sound business model.

#### II. PRIMARY BENEFICIARIES AND RELATED ACTIVITIES:

a. The existing business located at 7100 Grand River will be the primary beneficiary of this proposed improvement project as it allows for the continued expansion to maintain viability. The lot use would allow for current employees to maintain employment, current and future customers to have compliant areas to park and allow the business to maintain adequate on-site inventory levels to be profitable.

#### III. DESCRIPTION OF THE PROPOSED PROJECT AREA:

a. The present use of the area is raw land with no discernable use currently. The area is adjacent to the existing business located at 7100 Grand River. The property is near some residential structures that also back up to existing parking areas for other adjoining businesses in the immediate area. The portions of the raw land that would be improved will contain several buffers and landscaping to both maintain an improved area that is visually presentable and to allow for its incorporation into the surrounding areas with the most beneficial aesthetics.

#### IV. ENVIRONMENTAL IMPACTS RESOURCE CRITERIA

#### 1. SURFACE WATER, WATER SUPPLY QUALITY, AND GROUNDWATER:

#### **Assessment Questions:**

- 1. Are there visual or other indications of water quality problems on or near the site? No
- 2. Will the proposal involve discharge of sewage effluent into surface water bodies? No
- 3. Will the proposal involve a substantial increase in impervious surface areas? Yes If so, have runoff control measures been included in the design to insure protection of surface water? Yes

#### 2. GENERAL LAND USE

#### Assessment Questions:

- 1. Is the proposal consistent with local, regional or state comprehensive plans, policies, ordinances, and goals? Yes
- 2. Does the proposal comply with existing zoning regulations? Yes

#### 3. ENERGY

#### Assessment Questions:

- 1. Will the proposal require an increase in use of the area's energy resources (electricity, natural gas, coal, or fuel)? Yes Will there be a need for increased capacity of any energy resources supply due to the proposal? No
- 2. Discuss any steps taken by the proposal to conserve energy: LED Lighting efficiency.





# PROPOSED PARKING LOT

PARCEL ID # 11-13-100-039 PART OF THE NW 1/4 OF SECTION 13, T2N, R5E GENOA TOWNSHIP, LIVINGSTON COUNTY, MI

OWNERS/DEVELOPERS:

MLC MOTOR CARS 7100 GRAND RIVER AVE BRIGHTON, MI 48114

CIVIL ENGINEERING

AiD ENGINEERING SERVICES

520 W. 12 MILE ROAD MADISON HEIGHTS, MI 48071 Tel.: (248) 376-1786

Fax: (248) 398-3822

E-mail: AiDengineering@yahoo.com

ARCHITECTS/ ENGINEERS:

FUTURISTIC DESIGN CONSULTANT 520 W. 12 MILE ROAD

MADISON HEIGHTS, MI 48071 Tel.: (586) 707-0080

Fax: (248) 398-3822 E-mail: imadhermiz@gmail.com

LEGEND • ISSUED Drawing Index O REFERENCE ONLY ISSUED FOR: NO. DRAWING TITLE GENERAL INFORMATION A00 COVER SHEET / DRAWING INDEX T-1 TOPOGRAPHY SURVEY PARCEL 2 SP-1 TOPOGRAPHY SURVEY PARCEL 1 SP-2 PROPOSED PARKING LOT SITE PLAN ● SP-3 OVERALL SITE PLAN

LP-1 LANDSCAPE PLAN ES-1 SITE LIGHTING PLAN ES-2 LIGHTING CUT SHEET C-1 SITE ENGINEERING PLAN

PROPOSED PARKING LOT SCOPE OF WORK: SITE PLAN AND SITE ENGINEERING FOR THE VACANT PARCEL FOR PROPOSED PARKING LOT USED FOR THE CARS DISPLAY AND INVENTORY

BUILDING CODE INFORMATION


GOVERNING CODE: (SECTION 105.1) GENOA TOWNSHIP ZONING ORDINANCE LIVINGSTON COUNTY CODES AND REGULATIONE

2015 Michigan Building Code, MBC 2015 BUILDING USE & OCCUPANCY CLASSIFICATION (PER CH. 03)

EXISTING BUILDING USE: AUTO CAR SALES 'B', BUSINESS
PROPOSED USE: SAME WITH ADDITION OF PARKING LOT GOT THE DISPLAY OF CARS

Location Map

**Professional Seals** 



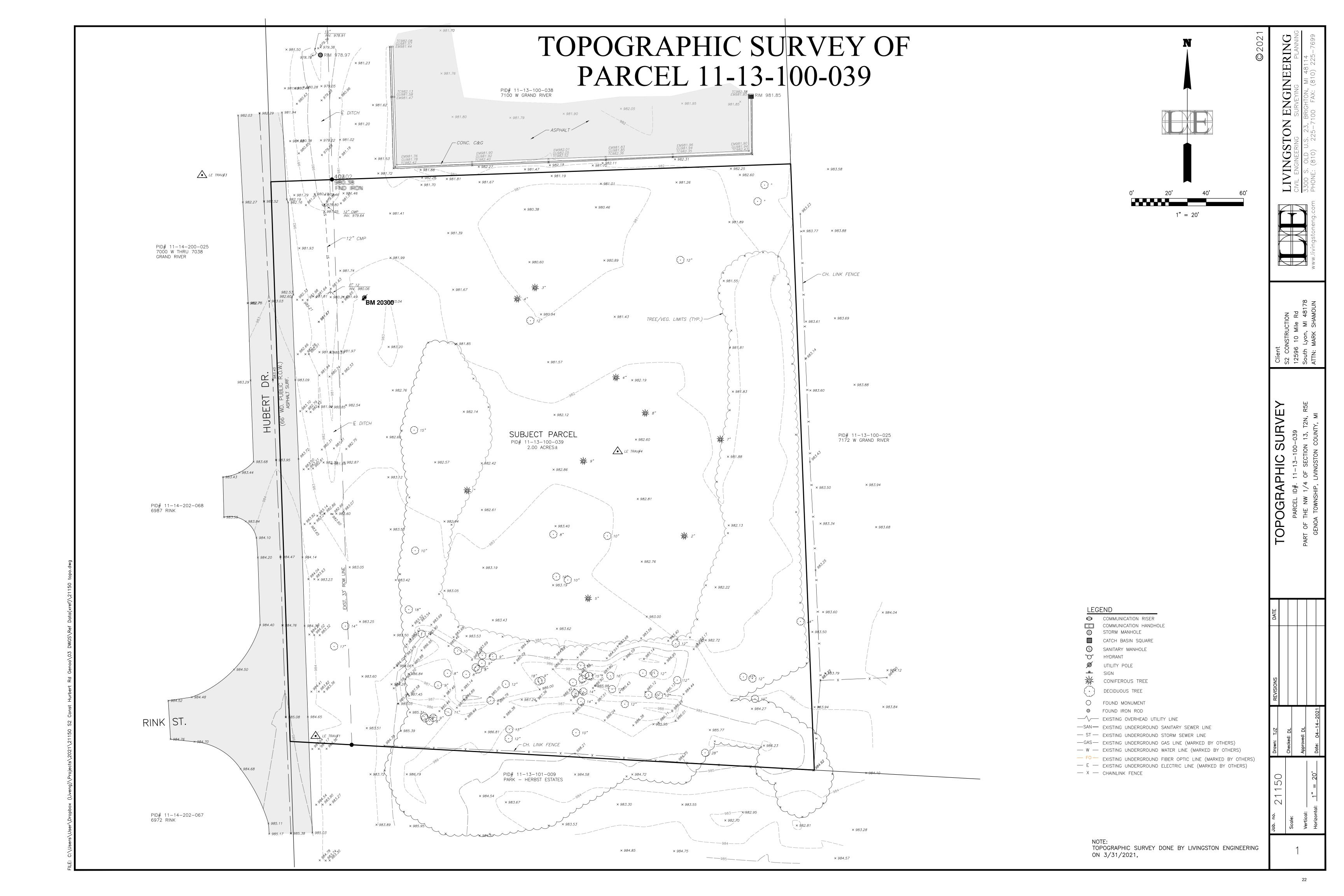
HERBST

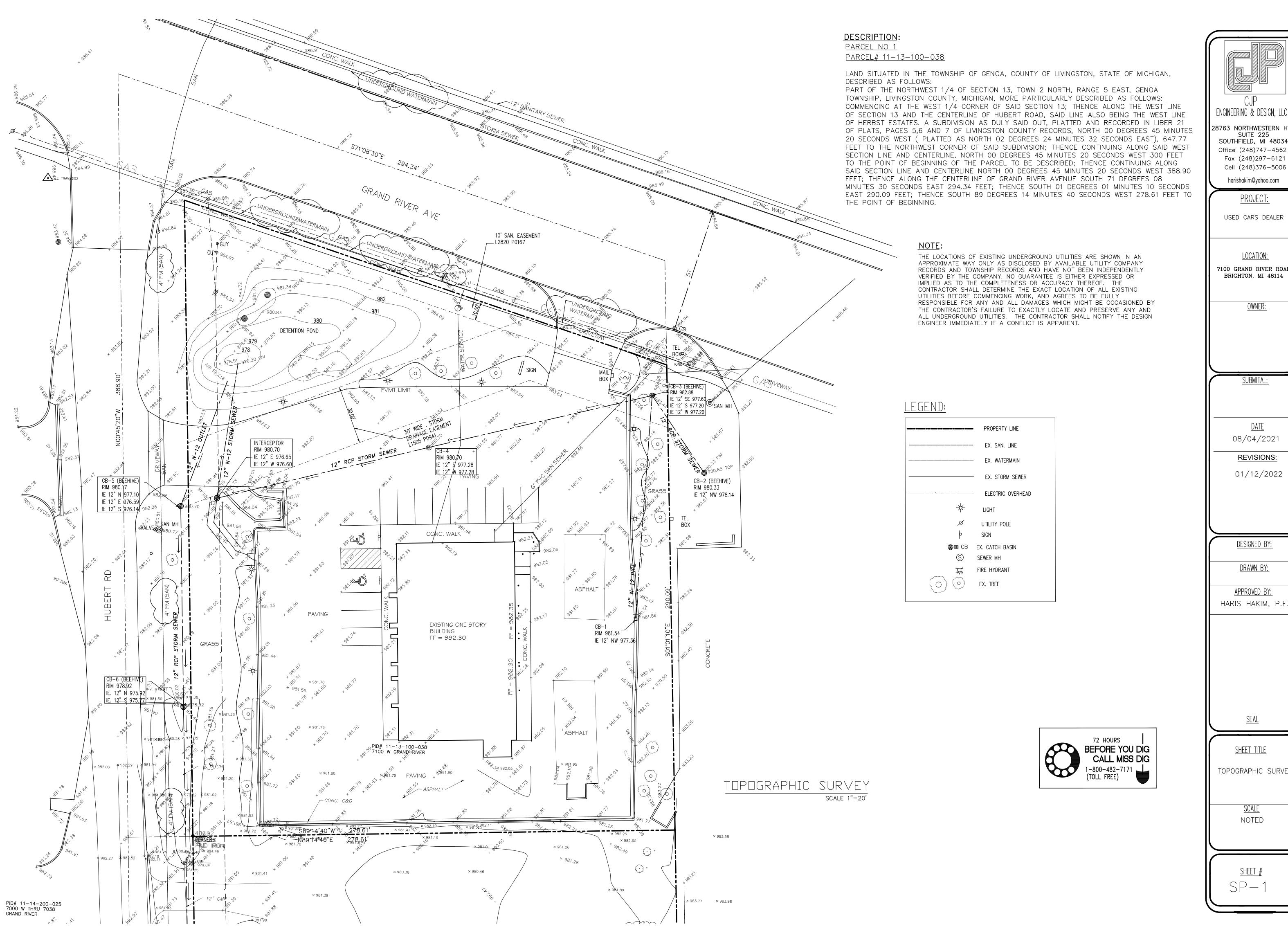
Issued For: **PERMIT** October 15, 2021

Project No. 021-05-Brighton

Set No.

NO SCALE





ENGINEERING & DESIGN, I

28763 NORTHWESTERN HWY SUITE 225 SOUTHFIELD, MI 48034 Office (248)747-4562 Fax (248)297-6121 Cell (248)376-5006

harishakim@yahoo.com

PROJECT:

USED CARS DEALER

LOCATION:

7100 GRAND RIVER ROAD BRIGHTON, MI 48114

OWNER:

SUBMITAL

08/04/2021

**REVISIONS**:

01/12/2022

DESIGNED BY:

DRAWN BY:

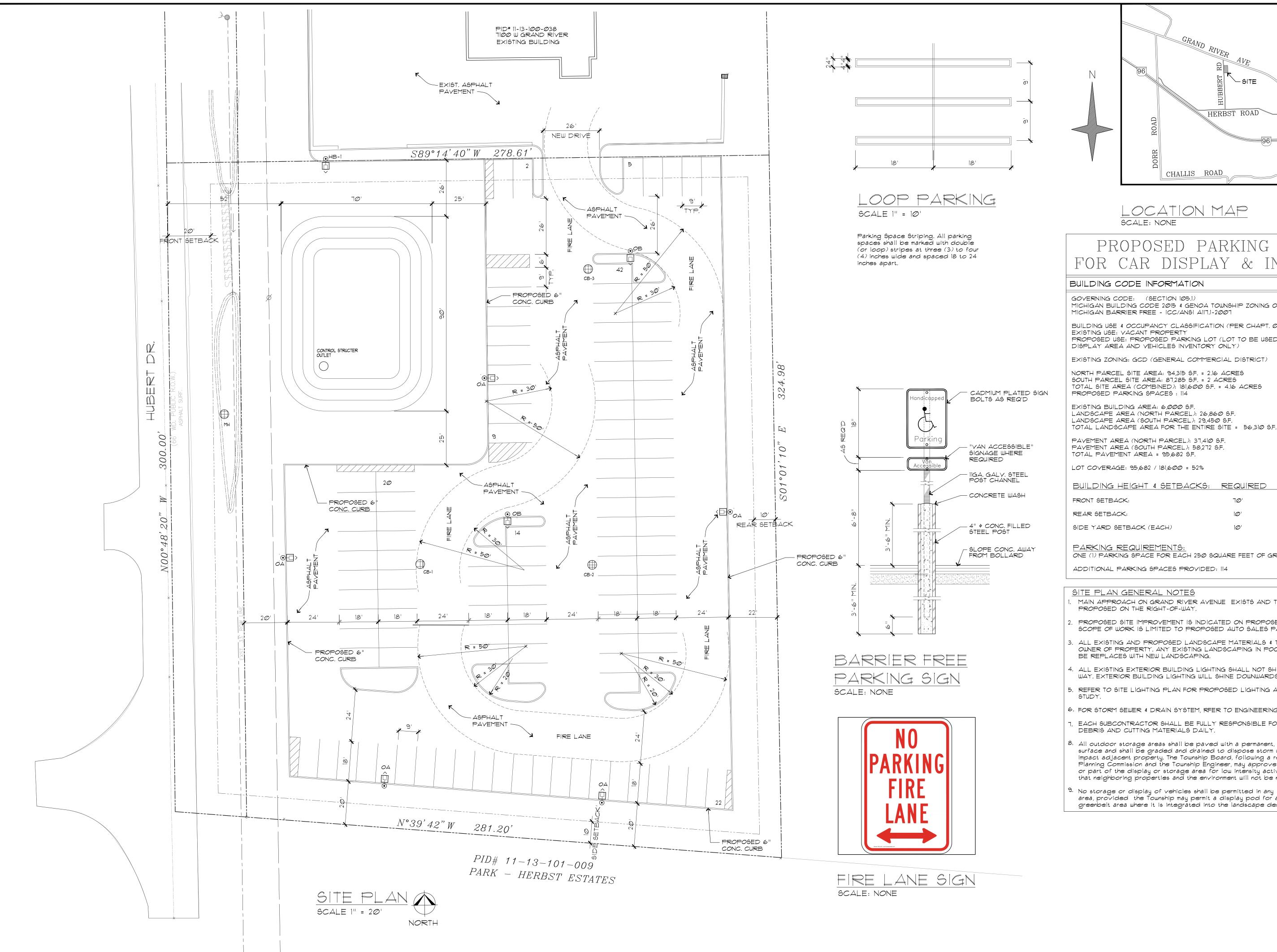
APPROVED BY:

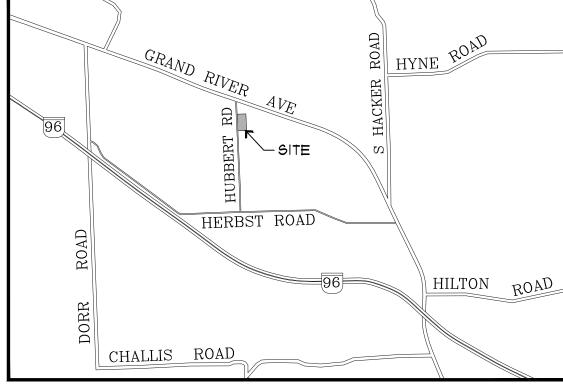
<u>SEAL</u>

SHEET TITLE

TOPOGRAPHIC SURVEY

NOTED





LOCATION MAP SCALE: NONE

# PROPOSED PARKING LOT FOR CAR DISPLAY & INVENTORY

### BUILDING CODE INFORMATION

GOVERNING CODE: (SECTION 105.1)

MICHIGAN BUILDING CODE 2015 & GENOA TOWNSHIP ZONING ORDINANCE MICHIGAN BARRIER FREE - ICC/ANSI AIIT.I-2007

BUILDING USE & OCCUPANCY CLASSIFICATION (PER CHAPT. 03): EXISTING USE: VACANT PROPERTY PROPOSED USE: PROPOSED PARKING LOT (LOT TO BE USED FOR SHOW DISPLAY AREA AND VEHICLES INVENTORY ONLY)

EXISTING ZONING: GCD (GENERAL COMMERCIAL DISTRICT)

NORTH PARCEL SITE AREA: 94,315 S.F. = 2.16 ACRES SOUTH PARCEL SITE AREA: 87,285 S.F. = 2 ACRES TOTAL SITE AREA (COMBINED): 181,600 S.F. = 4.16 ACRES PROPOSED PARKING SPACES: 114

EXISTING BUILDING AREA: 6,000 S.F. LANDSCAPE AREA (NORTH PARCEL): 26,860 S.F.

PAVEMENT AREA (NORTH PARCEL): 37,410 S.F. PAVEMENT AREA (SOUTH PARCEL): 58,272 S.F.

LOT COVERAGE: 95,682 / 181,600 = 52%

BUILDING HEIGHT & SETBACKS: REQUIRED PROVIDED

FRONT SETBACK: 7Ø' REAR SETBACK: SIDE YARD SETBACK (EACH)

PARKING REQUIREMENTS: ONE (1) PARKING SPACE FOR EACH 250 SQUARE FEET OF GROSS FLOOR AREA

ADDITIONAL PARKING SPACES PROVIDED: 114

## SITE PLAN GENERAL NOTES

- MAIN APPROACH ON GRAND RIVER AVENUE EXISTS AND TO REMAIN, NO WORK IS PROPOSED ON THE RIGHT-OF-WAY.
- PROPOSED SITE IMPROVEMENT IS INDICATED ON PROPOSED SITE PLAN PLAN. SCOPE OF WORK IS LIMITED TO PROPOSED AUTO SALES PARKING LOT.
- ALL EXISTING AND PROPOSED LANDSCAPE MATERIALS & TO BE MAINTAINED BY OWNER OF PROPERTY. ANY EXISTING LANDSCAPING IN POOR CONDITION SHALL BE REPLACES WITH NEW LANDSCAPING.
- 4. ALL EXISTING EXTERIOR BUILDING LIGHTING SHALL NOT SHINE ON THE RIGHT OF WAY. EXTERIOR BUILDING LIGHTING WILL SHINE DOWNWARDS.
- REFER TO SITE LIGHTING PLAN FOR PROPOSED LIGHTING AND PHOTOMETRIC
- 6. FOR STORM SEWER & DRAIN SYSTEM, RFER TO ENGINEERING SITE PLAN, SHEET C-1.
- EACH SUBCONTRACTOR SHALL BE FULLY RESPONSIBLE FOR THE CLEANUP OF DEBRIS AND CUTTING MATERIALS DAILY.
- 8. All outdoor storage areas shall be paved with a permanent, durable and dustless surface and shall be graded and drained to dispose storm water without negatively impact adjacent property. The Township Board, following a recommendation of the Planning Commission and the Township Engineer, may approve a gravel surface for all or part of the display or storage area for low intensity activities, upon a finding that neighboring properties and the environment will not be negatively impacted.
- 9. No storage or display of vehicles shall be permitted in any landscape greenbelt area, provided the Township may permit a display pod for an automobile within the greenbelt area where it is integrated into the landscape design.

E'ururistic Design Consultant

520 E. 12 MILE ROAD, SUITE 4 MADISON HEIGHTS, MI 48071

-mail: imad-potres@yahoo.d DESIGNED BY: Imad Potres


PH: (586) 707 -0080 FAX: (248) 398-3822

ZIVISIONS:

SITE PLAN

JR1
-13SEC OS] OP( Par The 0F N0,

SEAL / SIGNATURE

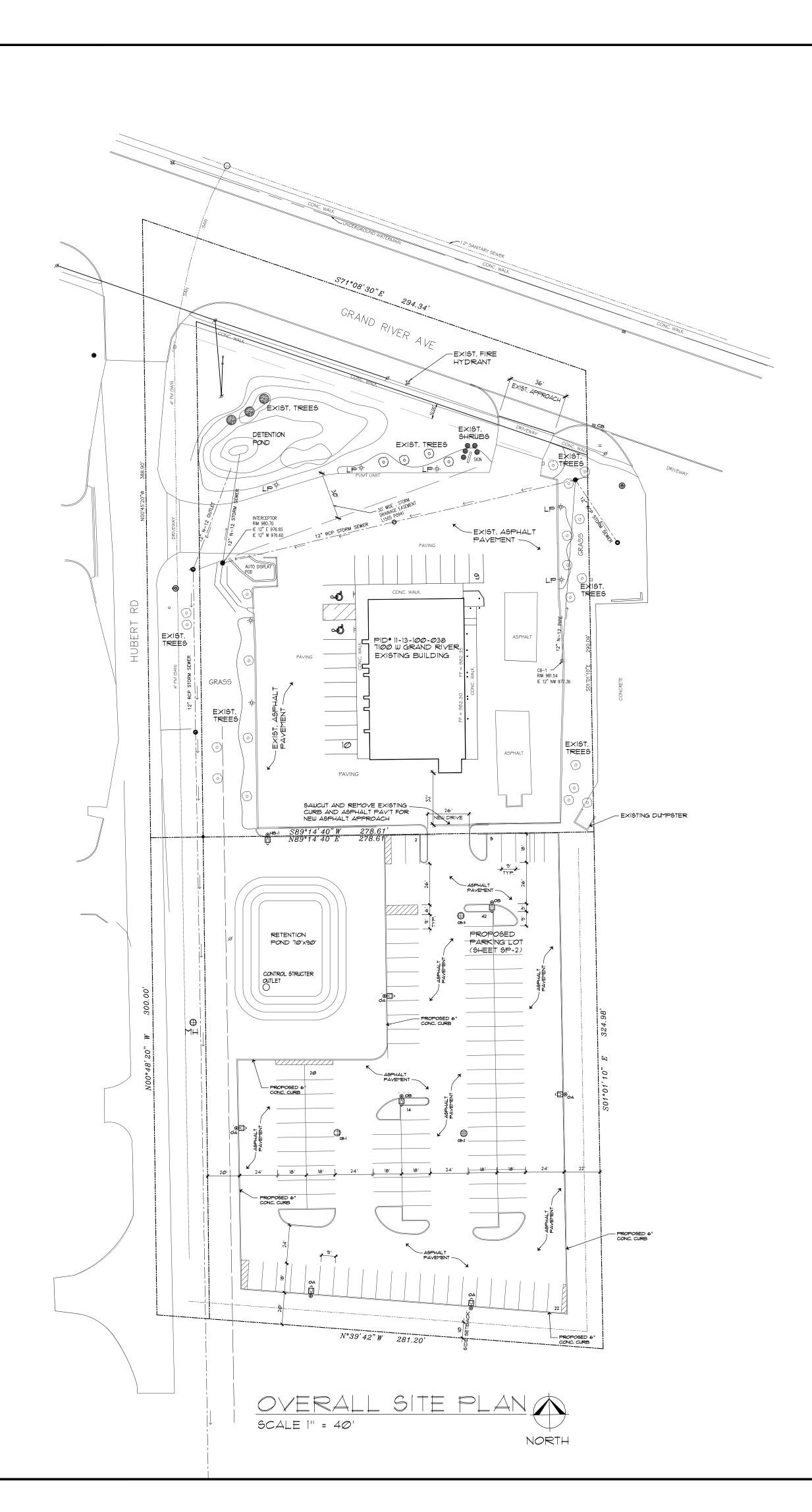


ARKIN( AN

SE E ROPOS

DRAWN BY: IMAD CHECKED BY: IMAD DATE: 06/23/2021

SHEET NO:



DESCRIPTION:
PARCEL NO 1
PARCEL# 11-13-100-038

LAND SITUATED IN THE TOWNSHIP OF GENOA, COUNTY OF LIVINGSTON, STATE OF MICHIGAN, DESCRIBED AS FOLLOWS:

PART OF THE NORTHWEST 1/4 OF SECTION 13, TOWN 2 NORTH, RANGE 5 EAST, GENOA TOWNSHIP, LIVINGSTON COUNTY, MICHIGAN, MORE PARTICULARLY DESCRIBED AS FOLLOWS: COMMENCING AT THE WEST 1/4 CORNER OF SAID SECTION 13± THENCE ALONG THE WEST LINE OF SECTION 13 AND THE CENTERLINE OF HUBERT ROAD, SAID LINE ALSO BEING THE WEST LINE OF HERBST ESTATES. A SUBDIVISION AS DULY SAID OUT, PLATTED AND RECORDED IN LIBER 21 OF PLATS, PAGES 5,6 AND 1 OF LIVINGSTON COUNTY RECORDS, NORTH ØØ DEGREES 45 MINUTES 2Ø SECONDS WEST (PLATTED AS NORTH Ø2 DEGREES 24 MINUTES 32 SECONDS EAST), 641.71 FEET TO THE NORTHWEST CORNER OF SAID SUBDIVISION± THENCE CONTINUING ALONG SAID WEST SECTION LINE AND CENTERLINE, NORTH ØØ DEGREES 45 MINUTES 2Ø SECONDS WEST 3ØØ FEET TO THE POINT OF BEGINNING OF THE PARCEL TO BE DESCRIBED± THENCE CONTINUING ALONG SAID SECTION LINE AND CENTERLINE NORTH ØØ DEGREES 45 MINUTES 2Ø SECONDS WEST 388.9Ø FEET± THENCE ALONG THE CENTERLINE OF GRAND RIVER AVENUE SOUTH 11 DEGREES Ø8 MINUTES 3Ø SECONDS EAST 294.34 FEET± THENCE SOUTH Ø1 DEGREES Ø1 MINUTES 1Ø SECONDS EAST 290.09 FEET± THENCE SOUTH 89 DEGREES 14 MINUTES 4Ø SECONDS WEST 278.61 FEET TO THE POINT OF BEGINNING.

NOTE

THE LOCATIONS OF EXISTING UNDERGROUND UTILITIES ARE SHOWN IN AN APPROXIMATE WAY ONLY AS DISCLOSED BY AVAILABLE UTILITY COMPANY RECORDS AND TOWNSHIP RECORDS AND HAVE NOT BEEN INDEPENDENTLY VERIFIED BY THE COMPANY. NO GUARANTEE IS EITHER EXPRESSED OR IMPLIED AS TO THE COMPLETENESS OR ACCURACY THEREOF. THE CONTRACTOR SHALL DETERMINE THE EXACT LOCATION OF ALL EXISTING UTILITIES BEFORE COMMENCING WORK, AND AGREES TO BE FULLY RESPONSIBLE FOR ANY AND ALL DAMAGES WHICH MIGHT BE OCCASIONED BY THE CONTRACTOR'S FAILURE TO EXACTLY LOCATE AND PRESERVE ANY AND ALL UNDERGROUND UTILITIES. THE CONTRACTOR SHALL NOTIFY THE DESIGN ENGINEER IMMEDIATELY IF A CONFLICT IS APPARENT.

Futuristic
Design
Consultant


520 E. 12 MILE RDAD, SUITE A
MADISDN HEIGHTS, MI 48071
PH: (586) 707-0080
FAX: (248) 398-3822
E-mail: imad-potres@yahoo.com

DESIGNED BY:
Imad Potres

RIVI	SIONS:	
1-	SITE PLAN	10/15/21
2-		
3-		
4-		
5-		
6-		

POSED PARKING LOT ARCEL ID # 11–13–100–039 He nw 1/4 of Section 13, T2N, R5E Township, Livingston county, Mi

AI / SICNATII



---

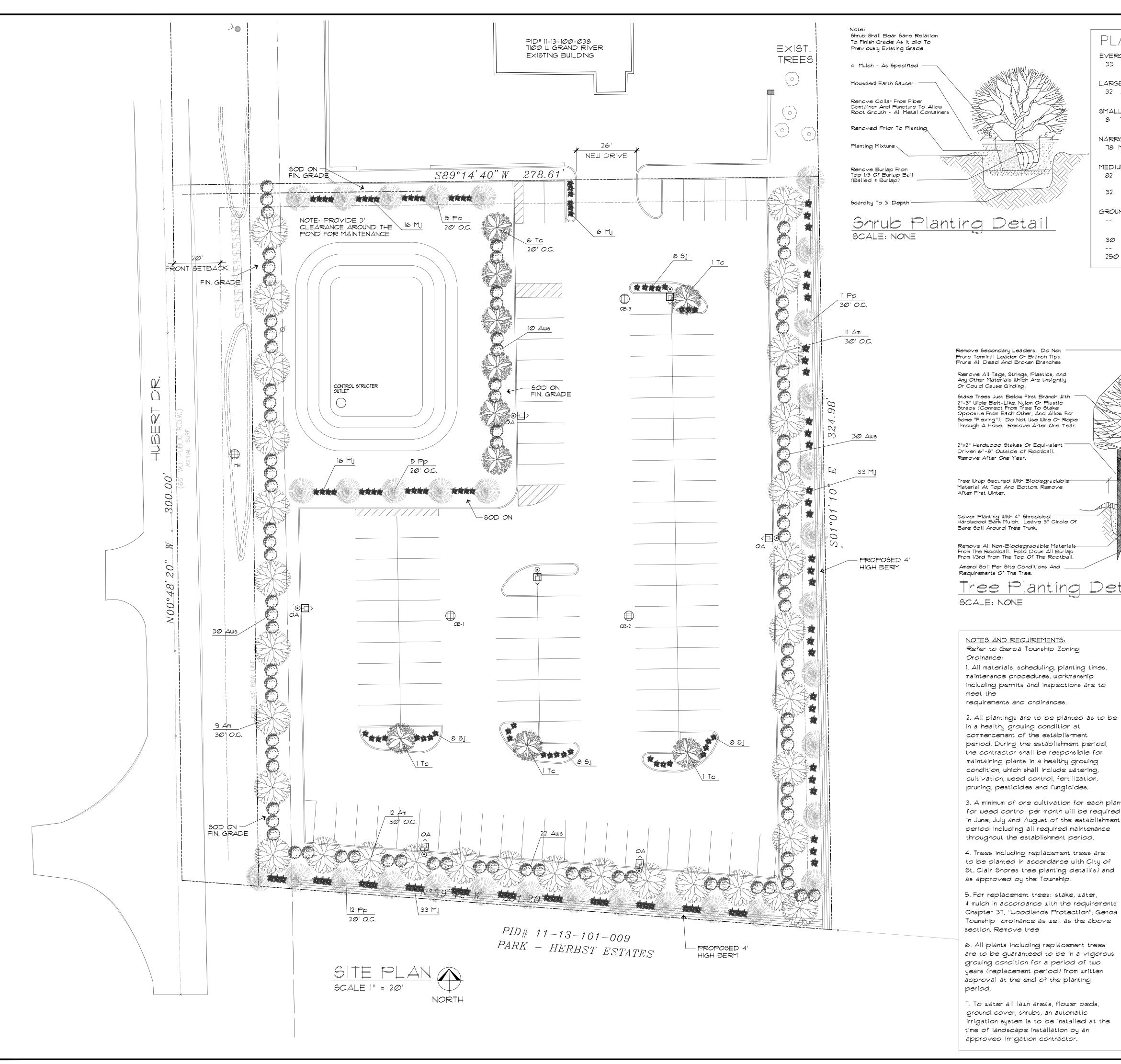
SITE PLAN

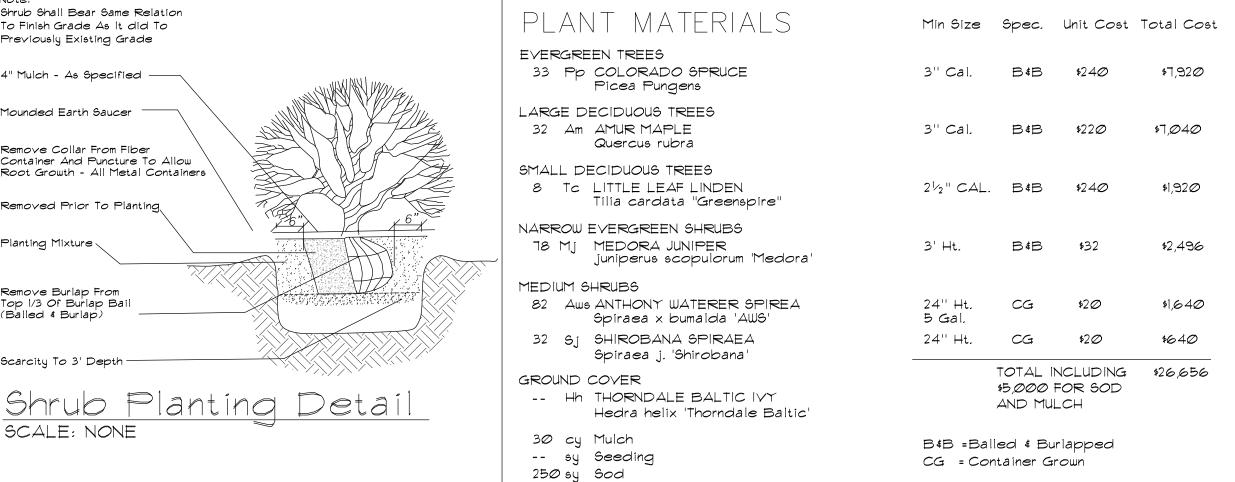
VERALL S

DRAWN BY: IMAD
CHECKED BY: IMAD
DATE: 06/23/2021

SHEET NO:

SP-3





Remove Secondary Leaders. Do Not Prune Terminal Leader Or Branch Tips. Prune All Dead And Broken Branches Remove All Tags, Strings, Plastics, And Any Other Materials Which Are Unsightly Or Could Cause Girding. Stake Trees Just Below First Branch With 2"-3" Wide Belt-Like, Nylon Or Plastic Straps (Connect From Tree To Stake Opposite From Each Other, And Allow For Some "Flexing"). Do Not Use Wire Or Rope Through A Hose. Remove After One Year. 2"x2" Hardwood Stakes Or Equivalent Driven 6"-8" Outside of Rootball. Remove After One Year. Tree Wrap Secured With Biodegradable Material At Top And Bottom. Remove Cover Planting With 4" Shredded Hardwood Bark Mulch. Leave 3" Circle Of Bare Soil Around Tree Trunk Remove All Non-Biodegradable Materials From The Rootball, Fold Down All Burlap From 1/3rd From The Top Of The Rootball Amend Soil Per Site Conditions And Requirements Of The Tree. Tree Planting Detail

Stake All Evergreen Trees Under 12' Ht. Guy All Evergreen Trees 12 Ht. And Ove NYLON BANDING (Not Tight) — Stakes Or Guys Shall Be Fastened 1/2 - 2/3 Up Trunk Of Tree Prune Only To Remove Broken Or Damaged Branches Plant So That Top of Root Ball Is Even With The Finished Grade Specified Planting Mix Remove Air Pockets Remove Top 1/3 Of Burlap From Tree Ball 2 x Ball Día. Hardwood Stakes 1-3 Stakes 2" x 2' Driven (Min. 18") Firmly Into Sub Grade Prior

Evergreen Tree Planting Detail SCALE: NONE

NOTES AND REQUIREMENTS: Refer to Genoa Township Zoning

1. All materials, scheduling, planting times, maintenance procedures, workmanship including permits and inspections are to

requirements and ordinances.

in a healthy growing condition at commencement of the establishment period. During the establishment period, the contractor shall be responsible for maintaining plants in a healthy growing condition, which shall include watering, cultivation, weed control, fertilization, pruning, pesticides and fungicides.

- 3. A minimum of one cultivation for each plant for weed control per month will be required in June, July and August of the establishment period including all required maintenance throughout the establishment period.
- to be planted in accordance with City of St. Clair Shores tree planting detail(s) and as approved by the Township.
- # mulch in accordance with the requirements Chapter 37, "Woodlands Protection", Genoa Township ordinance as well as the above section. Remove tree

6. All plants including replacement trees are to be guaranteed to be in a vigorous growing condition for a period of two years (replacement period) from written approval at the end of the planting

7. To water all lawn areas, flower beds, ground cover, shrubs, an automatic irrigation system is to be installed at the time of landscape installation by an approved irrigation contractor.

- 8. Excavate all planting± lawn and bed areas between the curb line and building 18" deep and install approved planting soil and/or sandy loam topsoil. For trees and beds install 4" diameter drain tile with filter sock in pea pebble at 2.5'- 3.0' deep and attach to storm sewer system.
- 9. In all lawn areas, remove debris, disc and till sub grade to 6" deep and install 4" deep of approved topsoil. Do not install sod or seed until grade is approved.
- 10. The prevention of damage to any utilities or the interruption of utility services, and the prevention of damage or littering onto adjacent property or public streets, sidewalks or other public thoroughfares with dirt, sediment, water, plant material or other miscellaneous debris which constitutes a public nuisance or hazard. All such debris shall be promptly removed.
- 11. The planting of all trees, shrubs and hedges in a manner which will not interfere with proper maintenance or cause damage to underground and overhead utility lines, public roadways or other public works. Evergreen and canopy trees shall not be planted closer than fifteen (15) feet from underground or overhead utilities.
- 12. All plant materials installed will be certified by the State of Michigan Department of Agriculture to be disease-free and pest-free and not of a species known to carry or be host to destructive pathogens or pests.

- 16. Mulch all shrub beds with 4" deep of processed shredded bark and perennial/flower beds with 2" deep of sphagnum peat and work 2" into soil.
- 17. Crown landscape parking peninsula evenly 6" high above curb.

18. Install steel bed edging 3116" x 5" as indicated per manufacturer recommendations

19. STATEMENT OF INTENT- As part of the submittal, the owner assures that the landscape plantings, materials etc. will be installed and maintained in accordance with the plan

20. REPLACEMENT PERIOD - Make tree and shrub replacements during the normal growing season and/or as notified by the City of Sterling Heights. Immediately remove dying or dead plants from the site and replace as early as possible.

- 13. All plant materials shall be northern nursery grown, No.1 grade, and installed according to accepted planting procedures. All plant materials shall meet current American Association of Nurserymen Standards. They shall be planted according to Genoa Township .
- 14. Plant materials, except creeping vine type plantings, shall not be located within four (4) feet of the property line.
- 15. All trees shall have a central leader and a radial branching structure, park grade trees are not acceptable, all shall be balled and burlapped (8\$8).

E'unurisnic Design Consultant

520 E. 12 MILE ROAD, SUITE MADISON HEIGHTS, MI 48071 PH: **(586)** 707 –0080


FAX: (248) 398-3822

-mail: imad-potres@yahoo DESIGNED BY: Imad Potres

RIVISIONS: SITE PLAN

5 9 X OF NO

SEAL / SIGNATURE



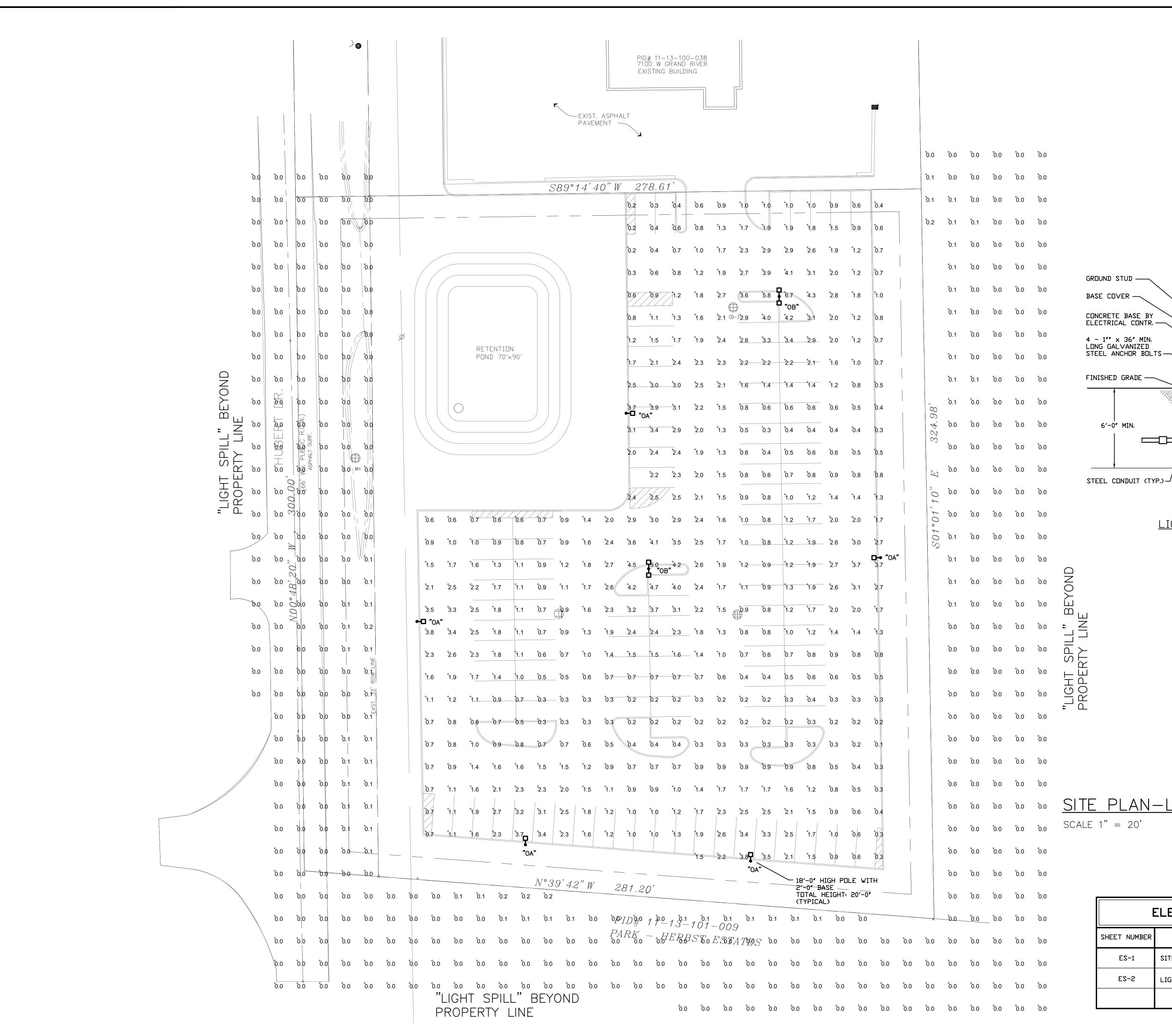
DATE

 $\vdash$ 

国 AP NDSC 

DRAWN BY: IMAD CHECKED BY: IMAD DATE: 06/23/2021







520 E. 12 MILE ROAD, SUITE A
MADISON HEIGHTS, **MI** 48071
PH: (586) 707–0080
FAX: (248) 398–3822
E-mall: lmad-potres@yahoo.com

DESIGNED BY: **Imad Potres** 

RIVISIONS:		
1-	SITE PLAN	01/03/22
2-		
3-		
4-		
5-		
6-		

- 18'-0" HIGH POLE WITH

-STEEL #5 REINFORCEMENT

-SCHEDULE 40 PLASTIC CONDUIT WITH GROUND WIRE

 $^-$ 3/4" Ø  $\times$  10' LONG COPPER GROUND ROD, 12" MINIMUM BELOW

-PVC TO STEEL ADAPTER

GRADE TO TOP OF ROD

48 HOURS DIG

CALL MISS DIC

800-482-7171 (TOLL FREE)

UTILITY INFORMATION, AS SHOWN, INDICATES APPROXIMATE LOCATIONS AND TYPES OF FACILITIES ONLY, AS DISCLOSED TO THIS FIRM BY THE VARIOUS UTILITY COMPANY'S RECORDS. NO GUARANTEE IS GIVEN OR IMPLIED AS TO THE COMPLETENESS OR ACCURACY THEREOF.

PRIOR TO CONSTRUCTION, ALL LOCATION AND DEPTHS OF EXISTING OVERHEAD AND UNDERGROUND UTILITIES IN CONFLICT WITH THE CONSTRUCTION OF PROPOSED IMPROVEMENTS SHALL BE VERIFIED IN THE FIELD.

DURING CONSTRUCTION, CONTRACTOR SHALL USE EXTREME CAUTION WHEN OPERATING NEAR OVERHEAD AND/OR BURIED UTILITIES.

CALL MISS DIG

RODS WITH TIE WIRES 12" O.C. (TYPICAL)

— #4 BARE C□PPER GROUND WIRE

TOTAL HEIGHT: 20'-0"

2'-0" BASE

- HANDHOLE

PARKING LOT # 11-13-100-039 OF SECTION 13, T2N, LIVINGSTON COUNTY, M LOT PROPOSED
PARCEL ID
OF THE NW 1/4
FNOA TOWNSHIP, ED

ART

SEAL / SIGNATURE

HTING LIG] ND

SITE PLAN – HOTOMETRIC

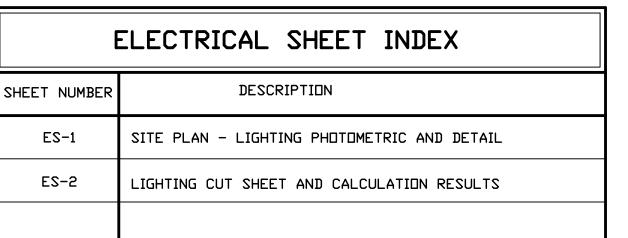
DRAWN BY: S.D. CHECKED BY: S.D. DATE: 01/03/22

ES-

SITE PLAN-LIGHTING PHOTOMETRIC

18"\_\_\_

LIGHT POLE DETAIL



Schedule											
Symbol	Label	QTY	Manufacturer	Catalog Number	Description	Lamp	Number Lamps	Filename	Lumens per Lamp	LLF	Wattage
<b>□</b> →	"OA"	5	Lithonia Lighting	DSX0 LED P5 50K T4M MVOLT HS	DSX0 LED P5 50K T4M MVOLT with houseside shield	LED	1	DSX0_LED_P5_50K_T4M_MV OLT_HS.ies	8985	0.95	89
D+0	"OB"	2	"OB" IS SAME	AS "OA", EXCEPT (2) HEADS							

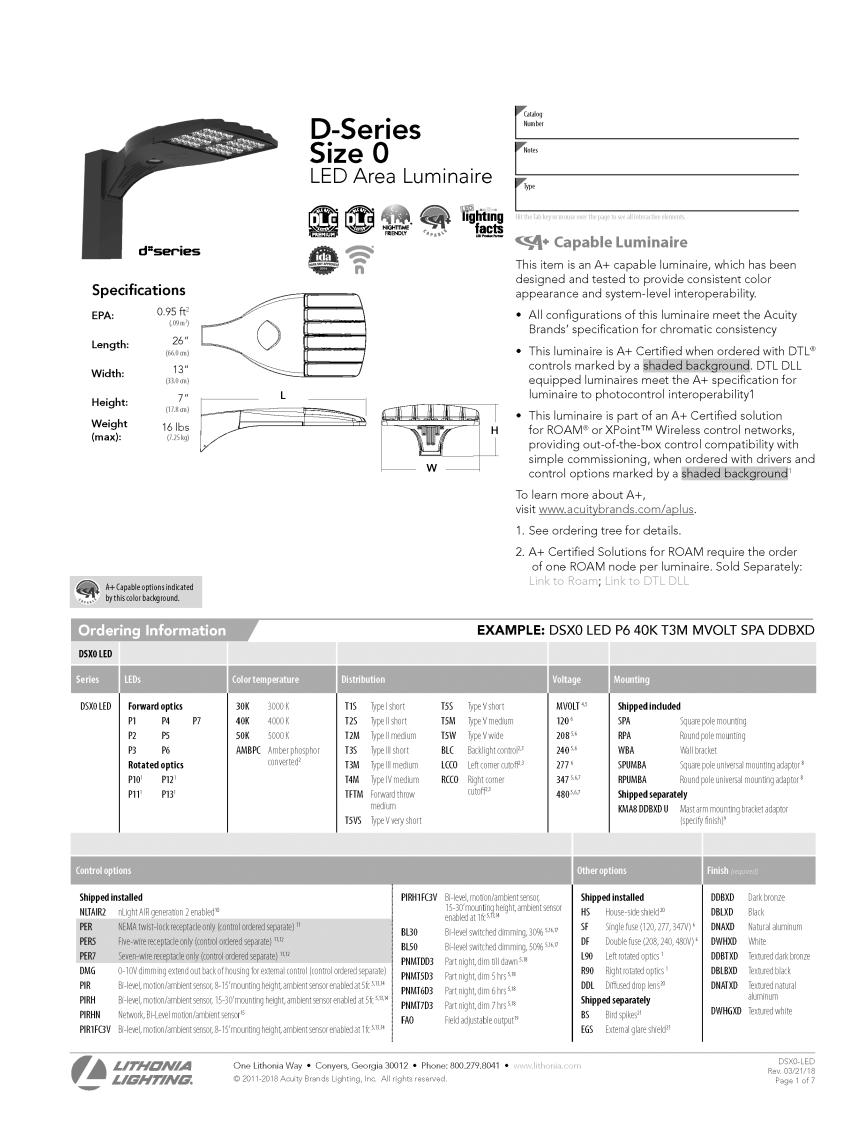
Statistics

LIGHT SPILL, BEYOND PROPERTY

Description

PARKING LOT

LINE



Max

0.2 fc 0.0 fc

6.7 fc 0.1 fc 67.0:1

N/A

LIGHTING FIXTURE TYPE: "DA" "DB" SAME AS "DA", EXCEPT TWO HEADS



520 E. 12 MILE ROAD, SUITE A MADISON HEIGHTS, MI 48071
PH: (586) 707-0080
FAX: (248) 398-3822
E-mail: imad-potres@yahoo.com

> DESIGNED BY: **Imad Potres**

RIVI	RIVISIONS:				
1-	SITE PLAN	01/03/22			
2-					
3-					
4-					
5-					
6-					
7-					

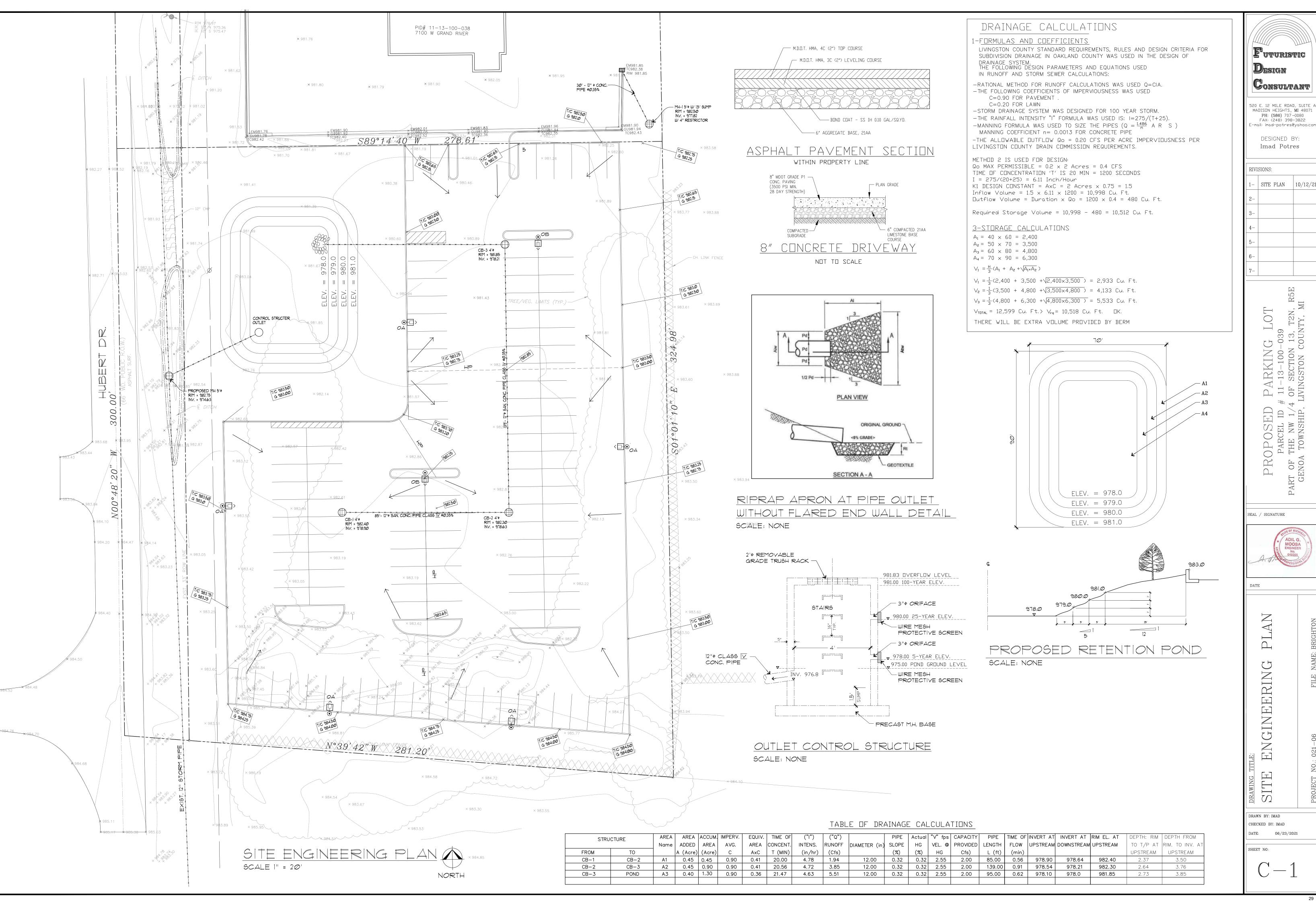
LOT

SEAL / SIGNATURE

DATE

DRAWN BY: S.D.

CHECKED BY: S.D. DATE: 01/03/22




Futuristic Design

Consultant

DESIGNED BY: Imad Potres

SITE PLAN

SEAL / SIGNATURE



NEERIN 

DRAWN BY: IMAD CHECKED BY: IMAD DATE: 06/23/2021

SHEET NO: 

## #2) A & J Cartage

The applicant for the A & J Cartage project has requested more time to work on their plans following the first round of review comments. Since publication and notice were mailed this item remained on the agenda for public comment purposes, but we are requesting that it be postponed to the March 14, 2022 meeting agenda.



# **GENOA CHARTER TOWNSHIP APPLICATION Sketch Plan Review**

#### TO THE GENOA TOWNSHIP PLANNING COMMISSION:

TEANTING COMMISSION:
APPLICANT NAME & ADDRESS: Wonderland Marine West, Inc.  If applicant is not the owner, a letter of Authorization from Property Owner is needed.
OWNER'S NAME & ADDRESS: Wonderland Marine West, Inc
SITE ADDRESS: 5796 E. Grand River Ave PARCEL #(s): 4711-15-200-03
APPLICANT PHONE: (517) 548-5122 OWNER PHONE: (819 923-8334
LOCATION AND BRIEF DESCRIPTION OF SITE: Tax Code 4711-15-200-037
Attached is the Proposed site Plan South Indicating
Where we want to put the Pole. Barn.
BRIEF STATEMENT OF PROPOSED USE:
Boat Storage Building
THE FOLLOWING IMPROVEMENTS ARE PROPOSED: To Build I more
Storage Pole Barn on our back acreage. It would be
the exact size of our other Barns 91 x 120
I HEREBY CERTIFY THAT ALL INFORMATION AND DATA ATTACHED TO AND MADE PART OF THIS APPLICATION IS TRUE AND ACCURATE TO THE BEST OF MY KNOWLEDGE AND BELIEF.
BY: Paul Rythell President
ADDRESS: 8400 Woodland Shore Dr. Brighton, MI 48114
Contact Information - Review Letters and Correspondence shall be forwarded to the following:
1.) Paul Mitter of V.P. PMitter @ Wonderland morrae Name Business Affiliation Email Address  Email Address
All sketch plans are allocated one (1) consultant review and one (1) Planning Commission meeting. If additional reviews or meetings are necessary, the applicant will be required to pay the actual incurred costs for the additional reviews. If applicable, additional review fee payment will be required concurrent with submittal for a Land Use Permit. By signing below, applicant indicates agreement and full understanding of this policy.
PRINT NAME: Gary E. M. Her, SR Paul R Mitter PHONE: 810-923-8334



February 9, 2022

Planning Commission Genoa Township 2911 Dorr Road Brighton, Michigan 48116

<b>Attention:</b>	Kelly Van Marter, AICP
	Planning Director and Assistant Township Manager
Subject:	Wonderland Marine – Sketch Plan Review #1
<b>Location:</b>	5796 E. Grand River Avenue – south side of E. Grand River, west of Dorr Road
Zoning:	GCD General Commercial, TCOC Town Center Overlay, and IND Industrial District

#### Dear Commissioners:

At the Township's request, we have reviewed the sketch plan submittal from Wonderland Marine for a new storage building in the southwest corner of the site (plans dated 12/28/21).

#### A. Summary

- 1. The applicant needs to clarify the parcel configuration in the southerly portion of the site to ensure strict compliance with setback requirements.
- 2. The applicant must demonstrate that allowable lot coverage ratios are met (buildings and impervious surfaces).
- 3. The metal building does not comply with the requirements of Section 12.01. The Commission has discretion over materials and design, per Section 12.01.04.
- 4. Pending input from the Township Engineer and Brighton Area Fire Authority, the Commission may allow the gravel surfacing to remain as an existing condition.
- 5. The parking notes on Sheet SP1 need to be revised or clarified with respect to whether parking modifications are proposed (appears to be an existing condition).
- 6. If new landscaping is proposed, a landscape plan must be provided.
- 7. A Buffer Zone A is required between IND and SR zoning, though the building placement does not allow for the required width.
- 8. Any existing landscaping in poor condition should be replaced as part of this project.
- 9. If new exterior lighting is proposed, a detailed lighting plan must be provided.

#### B. Proposal/Process

The applicant proposes construction of a new 10,920 square foot (91' x 120') storage building for the existing boat storage facility. The project area is in the southwest corner of the property, within IND zoning.

Indoor commercial storage (including boat storage) is permitted by right in the IND (Table 8.02).

Given the nature of the project in relation to the existing development, the proposal is eligible for sketch plan review (as opposed to full site plan review).

Procedurally, the Planning Commission has review and approval authority over the sketch plan. An Environmental Impact Assessment is not required as part of sketch plan review.

www.safebuilt.com 32



Aerial view of site and surroundings (looking north)

#### C. Sketch Plan Review

**1. Dimensional Requirements.** The plan depicts setbacks of 21.1 feet from the westerly lot line and 30 feet from the southerly lot line.

The actual parcel configuration in this portion of the property is unclear, and we request the applicant provide clarification on a revised plan.

If the line depicted to the west is the parcel boundary, then the 21.1-foot side yard setback is deficient (25 feet is required). Additionally, if this is the case, then the southerly lot line would be considered a rear lot line, and a 40-foot setback would be required.

If, however, the portion of the property fronting Gray Road is part of the same parcel, then the setbacks would be compliant.

Additionally, the applicant must demonstrate that maximum lot coverage ratios are met (40% for buildings and 85% for impervious surfaces).

**2. Building.** The proposal entails a metal building (both siding and roof). The amount of metal proposed (100%) is not within that allowed by Section 12.01 (25% maximum). However, the building appears to be consistent with many of the existing buildings on-site.

Building materials and colors are subject to review and approval by the Planning Commission.

Given the nature of the use, property and consistency with existing buildings, the Commission may allow this deviation in accordance with Section 12.01.04.

**3. Vehicular Circulation.** The existing site provides a paved driveway onto a portion of the development area, while the remainder of the area is surfaced with gravel.

Pending input from the Township Engineer and Brighton Area Fire Authority, the Commission may allow this to remain as an existing condition, although the Ordinance requires hard surfacing.

Genoa Township Planning Commission **Wonderland Marine** Sketch Plan Review #1 Page 3

**4. Parking.** The notes on Sheet SP1 indicate that 31 parking spaces are provided, per Ordinance requirements.

While the spaces appear to exist, the notes indicate that new parking is proposed. We request the applicant revise the notes to reflect that this is an existing condition, or provide clarification if new parking is actually proposed as part of this project.

**5. Landscaping.** If new landscaping is proposed as part of this project, the applicant must provide a landscape plan, per Section 12.02.

A Buffer Zone A, which entails a 50-foot width and mix of plantings, is required along the boundary between IND and SR zoning.

While there are existing plantings in this area, it does not appear that full buffer zone requirements are met, and the location of the proposed building is such that the required width cannot be provided.

The Commission has the ability to modify landscaping requirements, though given the nature of the property and the project, a full buffer zone may be warranted at this time.

Lastly, any existing landscaping in poor condition should be replaced as part of this project.

**6. Exterior Lighting.** If new exterior site lighting is proposed as part of this project, the applicant must provide a full lighting plan in accordance with Section 12.03 of the Township Zoning Ordinance.

Should you have any questions concerning this matter, please do not hesitate to contact our office.

Respectfully, **SAFEBUILT** 

Brian V. Borden, AICP Michigan Planning Manager



February 9, 2022

Ms. Kelly Van Marter Genoa Township 2911 Dorr Road Brighton, MI 48116

Re: Wonderland Boat Storage Addition

Site Plan Review No. 1

Dear Ms. Van Marter:

Tetra Tech conducted a review of the Wonderland Boat Storage sketch plan last dated January 28, 2021. The plans were completed by Desine Inc. Engineering on behalf of Wonderland Marine West, Inc. The site is on the south side of Grand River Avenue between Gray and Dorr Roads. The Petitioner is proposing an additional boat storage building in an existing gravel lot on the southwest corner of the parcel.

The proposed building is within the existing gravel lot and does not significantly increase the impervious surface of the site. The proposed building will not impact existing utilities or site access. Therefore, we have no engineering related concern to the proposed storage building. The provided site plan is confusing as it makes previously completed site improvements, such as the pavement around the exiting main building, appear to be proposed. The Township may wish to have this revised prior to approval.

Please call or email if you have any questions.

Sincerely,

Gary J. Markstrom, P.E.

Vice President

Shelby Byrne

**Project Engineer** 

## **BRIGHTON AREA FIRE AUTHORITY**



615 W. Grand River Ave. Brighton, MI 48116 o: 810-229-6640 f: 810-229-1619

February 7, 2022

Kelly VanMarter Genoa Township 2911 Dorr Road Brighton, MI 48116

RE: Wonderland Marine Storage Building

5796 E. Grand River Genoa Twp., MI

Dear Kelly:

The Brighton Area Fire Department has reviewed the above mentioned site plan. The plans were received for review on January 27, 2022 and the drawings are dated July 20, 1999 with latest revisions dated December 28, 2021. The project is for the construction of a new 10,950 square type-VB pole barn style S-2 buildings, to be utilized as boat storage. The site was last reviewed and approved by Genoa Township in 2016. The plan review is based on the requirements of the International Fire Code (IFC) 2021 edition.

- 1. The secondary access drive surface from Gray Rd. must be substantially improved. The drive is not well maintained, is not cleared of foliage and debris (site visit 2/7/2022). The gate is in disarray and is lacking a proper Knox padlock. The surface must be brought to its original approved condition capable of supporting the weight of a 84,000 pound emergency vehicle extending from Gray Rd. and for the entire length of the drive. The width of the drive shall be maintained at 20' wide with a 13½' overhead clearance. A knox padlock must be purchased and installed on the gate in conjunction with the owners lock for emergency vehicle access.
- 2. Provide names, addresses, phone numbers, emails of owner or owner's agent, contractor, architect, on-site project supervisor.

Additional comments will be given during the building plan review process (specific to the building plans and occupancy). The applicant is reminded that the fire authority must review the fire protection systems submittals (sprinkler & alarm) prior to permit issuance by the Building Department and that the authority will also review the building plans for life safety requirements in conjunction with the Building Department. If you have any questions about the comments on this plan review please contact me at 810-229-6640.

Cordially,

Rick Boisvert, FM,CFPS

Fire Marshal

 From:
 Matt Bolang

 To:
 Amy Ruthig

 Cc:
 Aaron Aumock

Subject: RE: Wonderland Marine Storage Building Date: Monday, February 7, 2022 3:45:28 PM

Attachments: <u>image002.png</u>

image003.png image004.png image005.png

Wonderland - First Submittal Package For Review.pdf

Amy,

Our only concern here is that a minimum of 3 feet from the roof overhang is maintained for the existing well location for maintenance access.

Thanks,

Matt

# Matt Bolang, MSA, REHS Deputy Health Officer Director of Environmental Health

Livingston County Health Department 2300 East Grand River Howell, MI 48843

517-552-6870 | www.lchd.org



E-mail Confidentiality Notice: This message, including any attachments, is intended solely for the use of the named recipient(s) and may contain confidential and/or privileged information. Any unauthorized review, use, disclosure, or distribution of any confidential and/or privileged information contained in this e-mail is expressly prohibited. If you are not the intended recipient, please contact the sender by reply e-mail and destroy any and all copies of the original message.

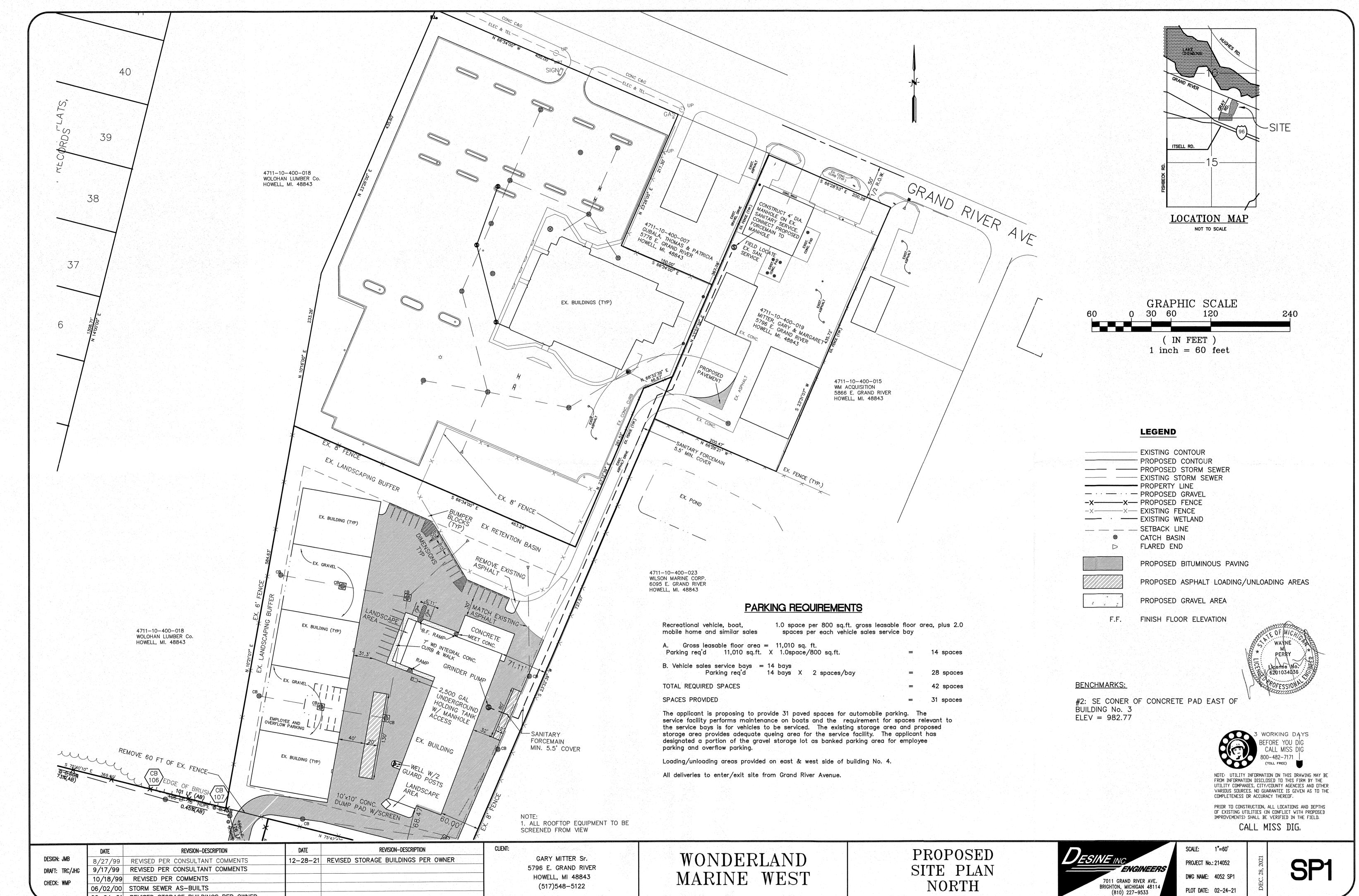
**From:** Amy Ruthig <amy@genoa.org> **Sent:** Tuesday, February 1, 2022 1:33 PM **To:** Matt Bolang <MBolang@livgov.com>

Subject: [EXT] Wonderland Marine Storage Building

"The e-mail below is from an external source. Please do not open attachments or click links from an unknown or suspicious origin."

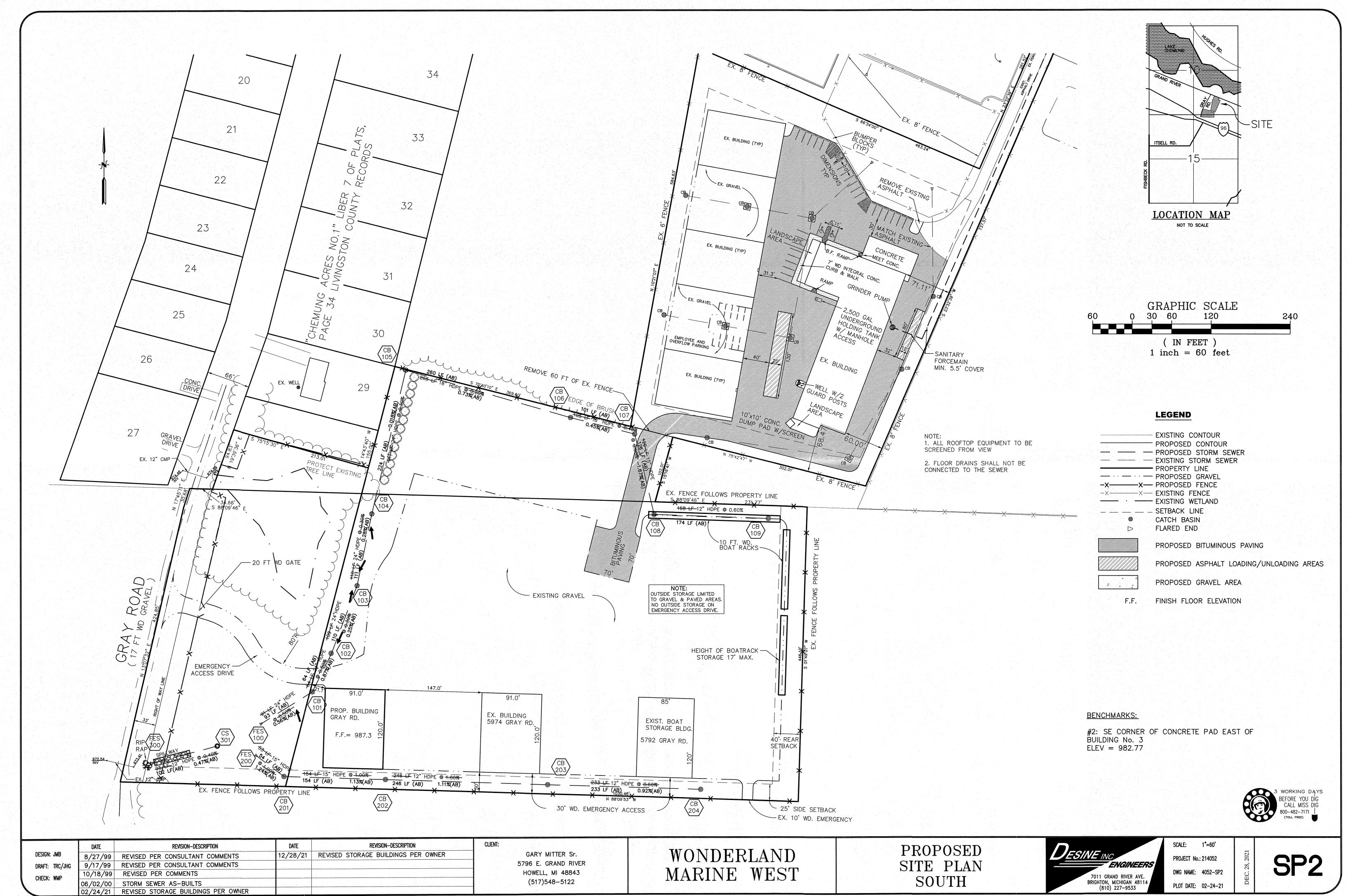
Attached is the Wonderland Marine Storage Building submittal.

This review is due my February 9<sup>th</sup>.



02-24-21 REVISED STORAGE BUILDINGS PER OWNER

PLOT DATE: 02-24-21



214052 WONDERLAND MARINA WEST

#### GENERAL SPECIFICATIONS

THE SITE SHALL BE GRADED TO PROVIDE DRAINAGE AWAY FROM THE BUILDING. MAINTAIN THE GRADE LEVELS AROUND THE BUILDING FLOOR PLAN.

CONCRETE WORK
THE CONCRETE WORK SHALL CONSIST OF ALL NECESSARY
PRECAST OR POUR-IN-PLACE CONCRETE AS PER BUILDING PLANS AND SECTIONS. THE CONCRETE SHALL MEET A MINIMUM COMPRESSIVE STRENGTH OF 3000 PSI AT 28 DAYS. ALL CONCRETE MIXES SHALL BE IN ACCORDANCE WITH ACI STANDARDS.

PRIMARY FRAMING COMPONENTS

TRUSSES: WOOD TRUSSES ARE SHOP/PLANT FABRICATED WITH CONNECTOR PLATES PER SPECIFICATIONS AND CONFORM WITH DESIGN CRITERIA ESTABLISHED BY THE TRUSS PLATE INSTITUTE (TPI) AND THE AMERICAN FOREST AND PAPER ASSOCIATION'S NATIONAL DESIGN SPECIFICATION FOR WOOD (NDS). DC\_ DETAILS. RAFTERS: RAFTER SIZES AND TYPE ARE SHOWN PER BUILDING

COLUMNS: WOOD COLUMNS FOR ROOF, WALL AND FLOOR SUPPORT SHALL BE MULTI-PLY NAIL-LAMINATED. EACH PLY OF UPPER AND LOWER PORTIONS (IF REQUIRED) SHALL BE FACTORY JOINED BY GLUED FINGER JOINTS BEFORE COLUMN PLIES ARE NAILED TOGETHER. IF PLACED IN GROUND, LOWER PORTION OF COLUMN FOR 12 INCHES MINIMUM ABOVE GROUND SHALL BE PRESERVATIVE TREATED TO .6PCF RETENTION OF CHROMATED COPPER ARSENATE (CCA) TYPE C (OXIDE BASIS). SEE FLOOR PLAN AND CROSS SECTIONS FOR CORRECT SIZES. WOOD STUDS: ALL STUD FRAMING SHALL BE #2 GRADE MINIMUM PRIMARY FRAMING IS FACTORY CUT TO LENGTHS REQUIRED. STUDS MAY BE A SINGLE PLY/DOUBLE PLY 2X4, 2X6, OR 2X8

MATERIAL. LOCATE STUDS AT 16", 24" OR 48" O.C. AS SHOWN

ON BUILDING DRAWINGS. SECONDARY FRAMING

WOOD FRAMING: ALL WOOD FRAMING SHALL BE #2 GRADE MINIMUM. THE SPECIES WILL VARY PER AVAILABILITY AND PLANT THE SPECIES MAY BE #2 MC-19 DOUG FIR LARCH UNLESS SPECIFICALLY NOTED OTHERWISE ON BUILDING DRAWINGS HEADERS: HEADER SIZES AND TYPE ARE SHOWN PER BUILDING DRAWINGS.

METAL CONNECTORS: ALL LIGHT GAUGE METAL CONNECTORS ARE GALVANIZED STEEL TO MEET OR EXCEED REQUIRED DESIGN STANDARDS.

ALL NON PRESERVATIVE TREATED WOOD SHALL BE WOOD: ALL NON PRESERVATIVE TREATED WOOD SHALL BE PLACED A MINIMUM OF 6 INCHES ABOVE FINISHED GRADE UNLESS SPECIFICALLY SHOWN LOWER ON CROSS SECTION(S). FASTENERS: ALL FASTENERS SHALL BE PER BUILDING DRAWINGS AND DETAILS.

IMPORTANT DIAPHRAGM INFORMATION
THE BUILDING IS DESIGNED USING THE ROOF AS A DIAPHRAGM (DEEP THIN BEAM) TO TRANSFER SIDEWALL ENDWALL, AND ROOF LOADS TO THE SHEAR WALLS WHICH THEN CARRY THE LOADS TO THE FOUNDATION. STEEL PANELS ARE AN INTEGRAL PART OF THE BUILDING STRUCTURE AND ANY FUTURE FIELD MODIFICATIONS OF LESTER STEEL PANELS MAY BE DETRIMENTAL TO THE BUILDING'S STRUCTURAL PERFORMANCE. BUILDING DESIGN IS BASED ON THE NUMBER, SIZE AND LOCATION OF OPENINGS ON THE DRAWINGS.

LESTERS (LESTER, LESTERS, OR LESTER'S, IS LESTER BUILDING SYSTEMS L.L.C.) ASSUMES NO RESPONSIBILITY FOR THE STRUCTURAL INTEGRITY OF THE BUILDING IF ADDITIONAL OPENINGS, NOT SHOWN ON THE DRAWINGS OR CHANGES IN LOCATION OR SIZE OF OPENINGS ARE UNDERTAKEN WITHOUT WRITTEN PERMISSION FROM A LESTER ENGINEERING REPRESENTATIVE

NOTES
SEE BUILDING DRAWINGS FOR OTHER SPECIFIC MATERIALS
REQUIRED FOR SPECIFIC JOB THAT MAY NOT BE INDICATED WITHIN

#### NOTICE TO BUILDERS

MEMBERS WITH IDENTICAL LENGTHS MAY HAVE DIFFERENT END USES AND MAY BE OF DIFFERENT SPECIES.

TO HELP INSURE THE CORRECT LENGTH AND SPECIES OF LUMBER IS USED IN ITS INTENDED APPLICATION, A COLOR CODE SYSTEM HAS BEEN ESTABLISHED.

THIS APPLIES TO FACTORY CUT PURLINS. GIRTS, BOTTOM CHORD BRACES AND FAVE NAILERS ONLY!

--- WALL GIRTS WILL HAVE ENDS PAINTED RED

BLACK --- PURLINS WILL HAVE ENDS PAINTED BLACK

---- BOTTOM CHORD BRACES WILL HAVE ENDS PAINTED PINK

BLUE --- EAVE NAILERS WILL HAVE ENDS PAINTED BLUE

ORANGE - HIGHER GRADE LUMBER IS SUBSTITUTED, ENDS PAINTED ORANGE

#### DEV/ICIONIC

8	TAL VIOIONO			
SYM.	PAGE	DATE	DESCRIPTION	BY



Miller Construction & Equipment Inc

West Branch

48661

PHONE: 989-345-2499

MORILE:

E-MAIL: gary.miller@millerconstequip.com

DRAWN BY: Brian Shire

FST\_PHONE: 800-826-4439

EXT 8638

# IMPORTANT SAFETY INFORMATION

ACCOMPANYING THIS BUILDING AND THESE ERECTION DRAWINGS IS THE LESTER ERECTION SAFETY INFORMATION PACKET. DIRECTIONS ON THE PACKET ENVELOPE OUTLINE SPECIFIC STEPS THAT MUST BE TAKEN BEFORE BUILDING ERECTION BEGINS.

THE ERECTION SAFETY INSTRUCTIONS (INCLUDED IN THE PACKET) PROVIDE DETAILED INFORMATION AND INSTRUCTIONS TO ASSIST IN SAFE BUILDING ERECTION. COPIES OF THE FOLLOWING WARNING LABELS ARE ALSO INCLUDED IN THE ERECTION SAFETY INFORMATION PACKET AND ON ROOF PANELS AND WOOD BUNDLES.



Wood Member Warning

Roof Panel Warning

**↑**WARNING

YOU MAY FALL FROM ROOF

INJURED

AND BE KILLED OR SERIOUSLY

PANELS ARE SLIPPERY

ANY PANEL CAN COLLAPSE

DO NOT STEP ON OR "NEAR" EDGE OF PANEL

DO NOT STEP WITHIN 3 FEET OF PANEL END.

LOOSE PANELS MAY SLIDE OUT

DO NOT STEP ON LODGE PANELS OR STACK

THESE WARNINGS AND SAFETY INSTRUCTIONS ARE NOT INTENDED TO BE COMPLETE AND COMPREHENSIVE SAFETY INSTRUCTIONS AND MAY VARY FROM APPLICABLE LAWS AND REGULATIONS. ALL LOCAL, STATE, AND OSHA SAFETY REGULATIONS MUST BE FOLLOWED AT ALL TIMES. THE ERECTION CONTRACTOR HAS ULTIMATE RESPONSIBILITY FOR WORKER SAFETY AND MUST COMPLY WITH ALL APPLICABLE SAFETY REGULATIONS.

### COMBINED LUMBER GRADES

LESTER GROUPS NDS LUMBER TYPES WITH SIMILAR DESIGN VALUES INTO COMBINED LUMBER GRADES. BLD DESIGN IS BASED ON THE LOWEST DESIGN VALUE FOR ANY LUMBER IN THE GROUP. THE FOLLOWING CHART SHOWS THE SPECIFIC NDS SIZE/SPECIES/GRADE LUMBER TYPES THAT CAN BE USED FOR EACH COMBINED LUMBER GRADE.

2x4 1250 1.4E MSR DFL or SYP 2x4 M9 & M29 DFL or SYP	Combo 2x6 #2 Lester 2x6 #2 DFL or SYP 2x6 1250 1.4E MSR D 2x6 M9 & M29 DFL o	FL or SYP	Combo. 2x8 #2 Lester 2x8 #2 DFL or SYP 2x8 975 1.4E MSR DFL or SYP 2x6 M9 & M34 DFL or SYP
2x4 1500 1.6E MSR DFL or SYP 2x4 M14 & M39 DFL or SYP	Combo 2x6 #1 Lester 2x6 #1 DFL or SYP 2x6 1500 1.6E MSR D 2x6 M14 & M39 DFL	FL or SYP or SYP	Combo 2x8 #1 Lester 2x8 #1 DFL or SYP 2x8 1200 1.6E MSR DFL or SYP 2x8 M14 & M29 DFL or SYP 2x8 M39 DFL or SYP
2x4 M17 - M20 DFL or SYP 2x4 M40 DFL or SYP	Combo 2x6 Premium I 2x6 SS DFL or SYP 2x6 1800 1.6E MSR D 2x6 M17 - M20 DFL 2x6 M40 DFL or SYP	FL or SYP or SYP	Combo         2x8         Premium         Lester           2x8         SS         DFL         or         SYP           2x8         1800         1.6E         MSR         DFL         or         SYP           2x8         M17         —         M20         DFL         or         SYP           2x8         M40         DFL         or         SYP
	Combo 2x10 #1 Lester 2x10 #1 DFL or SYP 2x10 1050 1.6E MSR 2x10 M12 & M29 DFL 2x10 M35 DFL or SYP	DF or SYP or SYP	Combo 2x10 Premium Lester 2x10 SS DFL or SYP 2x10 1650 1.6E MSR DF or SP 2x10 M17 - M20 DFL or SYP 2x10 M14, M39, M40 DF or SP
ABBREVIATIONS AND SYI	MBOLS	COLUMN IDENT	SIGNATION REST

#### DETAIL IDENTIFICATION

DRAWING LETTER TITLE PAGE NUMBER

WITHIN THE DIVISION.

SCALE: DWG SCALE

EACH DETAIL HAS A FIVE DIGIT ALPHA-NUMERIC NAME THERE ARE TWO LETTERS AND A THREE DIGIT NUMBER.

246 DETAIL NUMBER

GROUP DIVISION THE FIRST LETTER DESIGNATES A BROAD SUBJECT GROUP. THE SECOND LETTER SHOWS A SUBDIVISION WITHIN THE GROUP. THE THREE DIGIT NUMBER INDICATES A SPECIFIC DETAIL

GROUP SUBJECT

= ELEVATIONS & FLOOR PLANS

= WALL SECTIONS

= PANEL LAYOUTS IF REQUIRED

= ENGINEERING INFORMATION

= FOUNDATIONS

= WALL STRUCTURAL FRAMING

= STRUCTURAL HEADERS

= WALL OPENING FRAMING

= TRUSS (ROOF SUPPORT)

= BRACING

= EAVE TREATMENT (SIDES & ENDS)

= ROOF FINISH

WALK DOORS AND WINDOWS

= SUDING AND OVERHEAD DOORS

= EXTERIOR WALL FINISH

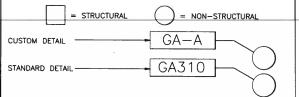
= ACCESSORIES SUBJECT

ALL DETAILS ARE ARRANGED IN ALPHABETICAL AND NUMERIC ORDER /ITHIN THE STRUCTURAL & NON STRUCTURAL DETAIL SETS.

NO PAGE NUMBER IS GIVEN!!!

SYMBOL DESIGNATION

THE FOLLOWING SYMBOL DESIGNATIONS INDICATES THE DETAIL TO REFER TO FOR ADDITIONAL INFORMATION.



# MATERIAL SHORTAGES AND DAMAGE

# CONTACT INFORMATION:

DIRECT DIAL: (320) 395-5263

LESTER SWITCHBOARD/RECEPTIONIST: (800) 826-4439 EXT. 5263

OWNER: Wonderland Marine West

10,920

OCCUPANCY S1

25

21

N/A

90.9

90.9

3000

INDEX REFERENCE

SOIL BEARING TO BE TESTED ON SITE PRYOR TO

2. NO FIRE SUPPRESSION OR EGRESS LIGHTING

BUILDING SPECIFICATIONS

PARTITION FRAMING SECTION

ENDWALL FRAMING SECTION

IBC-2015

115: RISK CAT II

BLD ADDRESS: Howell, MI

BUILDING USE: Storage

CONSTRUCTION: V-B

GROUND SNOW LOAD

ROOF SNOW LOAD

ROOF DEAD LOAD

IMP. FACTOR SNOW

CEILING DEAD LOAD

FLOOR LIVE LOAD

**EXPOSURE** 

CODE

NOTE:

**PAGE** 

2

3

4

5

6

8

9

10

11

SOIL BEARING

ALLOWABLE WIND SPEED

ULTIMATE WIND SPEED

WARRANTY WIND SPEED

CONCRETE PLACEMENT

**ELEVATIONS** 

COLUMN PLAN

SIDEWALL SECTION

ENDWALL SECTION

DETAILS TO END

TRUSS ENGINEERING

FLOOR PLAN

AREA:

EMAIL:

orders@lesterbuildings.com

KE OF MICH ROFESSIONAL

THIS CERTIFICATION IS LIMITED TO THE STRUCTURAL DESIGN OF THE FRAMING AND COVERING PARTS MANUFACTURED BY LESTER BUILDING SYSTEMS, ALL OTHER ITEMS SUCH AS EQUIPMENT, VENTILATION, PLUMBING, ELECTRICAL, ERECTION, DOORS, FIRE RESISTIVE REQUIREMENTS, INSPECTION, CONCRETE FLOORS, ETC. IS THE RESPONSIBILITY OF OTHERS.

STRUCTURAL DESIGN - ONLY ENGINEER STAMP BOX

**ESTER** 

SF

PSF

PSF

PSF

PSF

PSF

MPH

MPH

MPH

PSF

Ó

 $\sim$ 0

o.

26,1

120 × 36662

×Θ

91

સ્ર

DEALE Miller 276 West

struction M-55

DIA OR Ø -- DIAMETER SF OR Ø -- SQUARE FEET - BUILDING -- BOTTOM
-- CEMENT COATED
-- COLUMN CONC -- CONCRETE
DF -- DOUGLAS FIR
DGB -- DIAG. GABLE BRACE -- FXIT LIGHT -- FIRE EXTINGUISHER FBO -- FURNISHED BY OTHERS (NOT BY LESTER BLDG SYS) -- FOUNDATION
-- FINISH

-- FLOOR(ING)

GALV -- GALVANIZED
HDR -- HEADER
INT -- INTERMEDIATE
INS -- INSULATION

-- FOOT OR FEET

-- FINISH OPENING -- GAUGE

 ← -- CENTERLINE
 LF -- LINEAR FOOT
 MO -- MASON OPENING
 MSR -- MACHINE STRESS RATED LUMBER MPH -- MILES PER HOUR

O.C. — ON CENTER
OVHD — OVERHEAD
OVHG — OVERHANG
OPG — OPENING PB -- POLE BARN NAIL (RING SHANK)

RO -- ROUGH OPENING -- POUNDS PER SQUARE INCH -- POUNDS PER SQUARE FOOT -- RING SHANK (NAIL) -- SQUARE

SYP -- SOUTHERN YELLOW PINE T&G -- TONGUE AND GROOVE
TYP -- TYPICAL
TRID -- TREATED -- UNLESS NOTED OTHERWISE
-- VAPOR BARRIER
-- WINDOW

W/ -- WITH W/O -- WITH OUT

COLUMN IDENTIFICATION KEY FS = FLUSH SIDEWALL F = FACF PLYFE = FLUSH ENDWALL

FLUSH ENDWALL-

DIMENSION POINT ON FLOOR PLAN

= HEADER BEARING PLY P = PLUS PLYFG = FLUSH GLUED HI = INTERIOR POCKET

SIZE: 2X6, 2X6, 2X6 COLUMN LENGTH

F6FS444

COLUMN: FE666 - 24'

O.S. FACE OF COL

NO TRUSS

TRUSS FS666J6 FS666J6

P6FS666

TRUSS BEARING PLY

COLUMN EAR FULL HT.

HEADER BEARING PLY

FXAMPLES OF

COLUMN DETAIL

FS6666

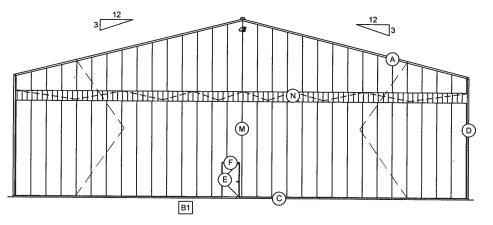
FS88.J88

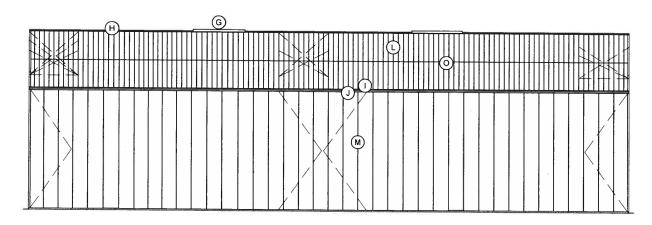
DOOR OPNG

SIDE OF COL

-2 PLY TRUSS

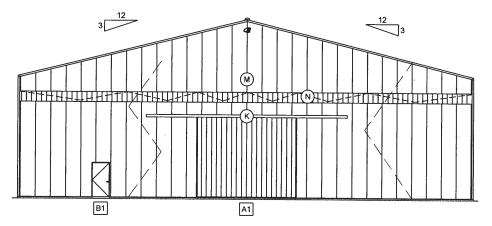
DA003

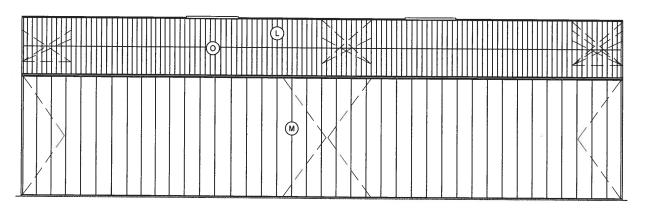




(A2) ENDWALL 1 ELEVATION 1" = 20'

(B2) SIDEWALL 1 ELEVATION





**ENDWALL 2 ELEVATION** 

SIDEWALL 2 ELEVATION 1" = 20'

#### BUILDING COLORS

BUILDING COLOR	ა		
ROOF METAL	BONE WHITE	SLDG DR PANEL	PEWTER GRAY
SIDEWALL	PEWTER GRAY	SLDG DR VERTS	
ENDWALL		SLDG DR JAMB TR	
GABLES		SLDG DR TRACK	QUAKER GRAY
BASE	QUAKER GRAY	OVHD DR PANEL	
CORNER	QUAKER GRAY	OVHD DR TRIM	
EAVE/FASCIA		WALK DR ————	AJ WHITE
GABLE/RAKE	QUAKER GRAY	WALK DR TRIM	QUAKER GRAY
SOFFIT ———		WINDOW ————	
WAINSCOT		WINDOW TRIM	_
ACCENT PANEL		SHUTTERS	
GABLE LOUVER		SIG DR FIELD -	
INSUL WL BATTEN		SIG DR TRIM	
RIDGE CAP		SIG DR JAMB TR ———	
RIDGE VENT ———		SIG DR WINDOW	
CUPOLA ROOF ———		SIG DR TRACK	
CUPOLA BODY ———		LARGE DOOR ———	
CUPOLA BASE		LARGE DOOR TRIM	
GUTTER		DUTCH DR FRAME	
DOWNSPOUT		DUTCH DR INSERT	
PORCH ROOF ———		SHINGLES	
PORCH COL CVR ———		MANSARD ROOF ———	
PORCH CRWN/VBLK —		MANSARD EAVE ———	
PORCH SOFT/CLG ————————————————————————————————————		MANSARD SOFFIT	
CURTAIN OPNG TR ——		MODERRA	
CONTAIN OPING TR		BOX STALL GRILLS ——	

FIN	IISH SCHEDULE	$\circ$	
ID	LOCATION	DESCRIPTION	DETAILS
	FINISH	ELEVATIONS ARE NOT FOR PANEL LAYOUT	
	FINISH	SEE PANELGEN REPORTING FOR ACTUAL LAYOUT	
Α	RAKE TRIM	#820 RAKE AND CORNER	JF330
С	BASE TRIM	#190 BOTTOM CLOSURE	MF113
D	CORNER TRIM	#820 RAKE AND CORNER	MF511
Ε	WALK DR TRIM	#890 SIDE JAMB C TRIM	KC471
F	WALK DR TRIM	#260 J TRIM	KC471
G	RIDGE TRIM	LIGHTED RIDGEVENT	OA016
Н	RIDGE TRIM	#152 SOLID RIDGELITE	JF705
1_	EAVE TRIM	#170 STANDARD EAVE	MF406
J	EAVE TRIM	#674 FASCIA W/DRIP	JF153
K	SLIDING DR TRIM	#216 TRACK COVER	LB112
L	R1, R2	FINISH: UNI-RIB 28GA - AZ50 SMP	JF044
М	E1, E2, S1, S2	FINISH: UNI-RIB 28GA - AZ50 SMP	MF044
Ν	EAVELIGHT	24" EAVE ACRYLIT- CONTINUOUS BRACING	MF045
0	ROOF SPLICE	1'-0" ROOF SPLICE	JF066

OPENING SCHEDULE | ID | MODEL | NOMINAL |
| A1 | 16 HIGH METAL CLAD SPLIT SLIDING DOOR | 240x192 |
| B1 | WLK DOOR 5100 SOLID | 36x80 |

THIS CERTIFICATION IN LAMITED TO THE STRUCTURAL DESIGN OF THE FRAMING AND COVERING PARTS MANUFACTURED BY LESTER BUILDING SYSTEMS, ALL OTHER ITEMS SUCH AS EQUIPMENT, VENTILATION, PLUMBING, ELECTRICAL, ERECTION, DOORS, FIRE RESISTIVE REQUIREMENTS, INSPECTION, CONCRETE FLOORS, ETC. IS THE RESPONSIBILITY OF OTHERS.

DA003

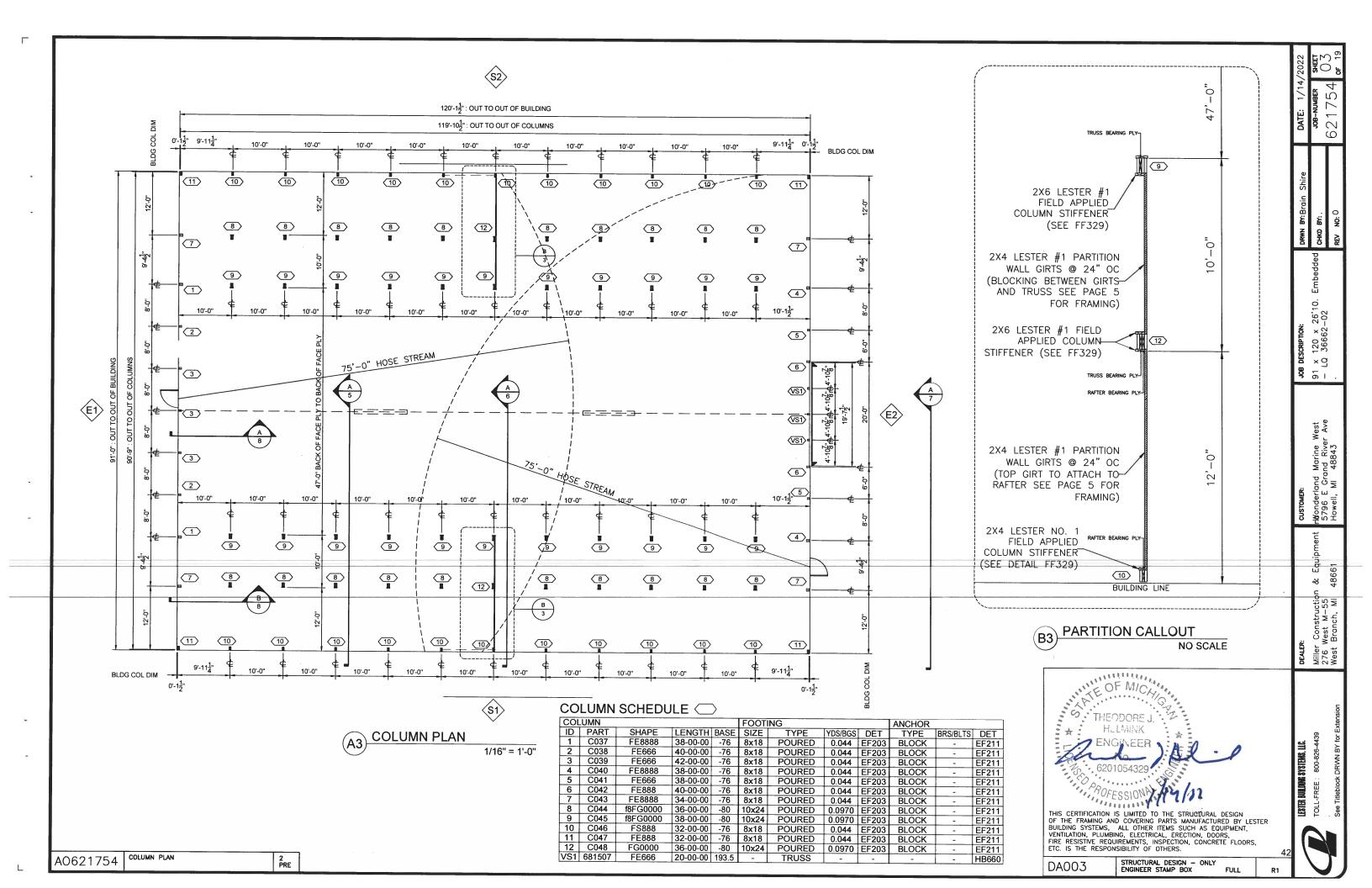
STRUCTURAL DESIGN - ONLY ENGINEER STAMP BOX FULL

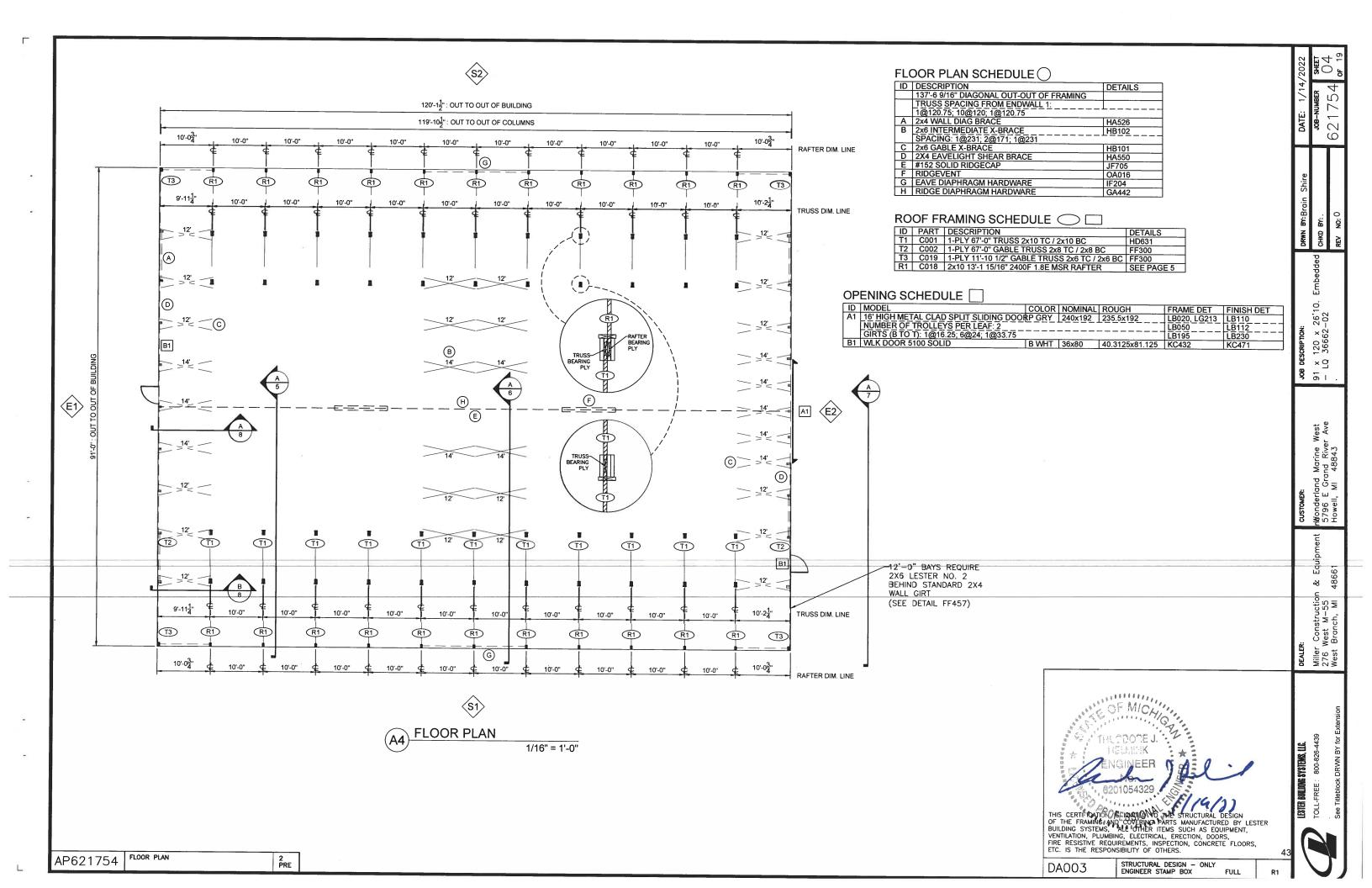
& Eq. 48661

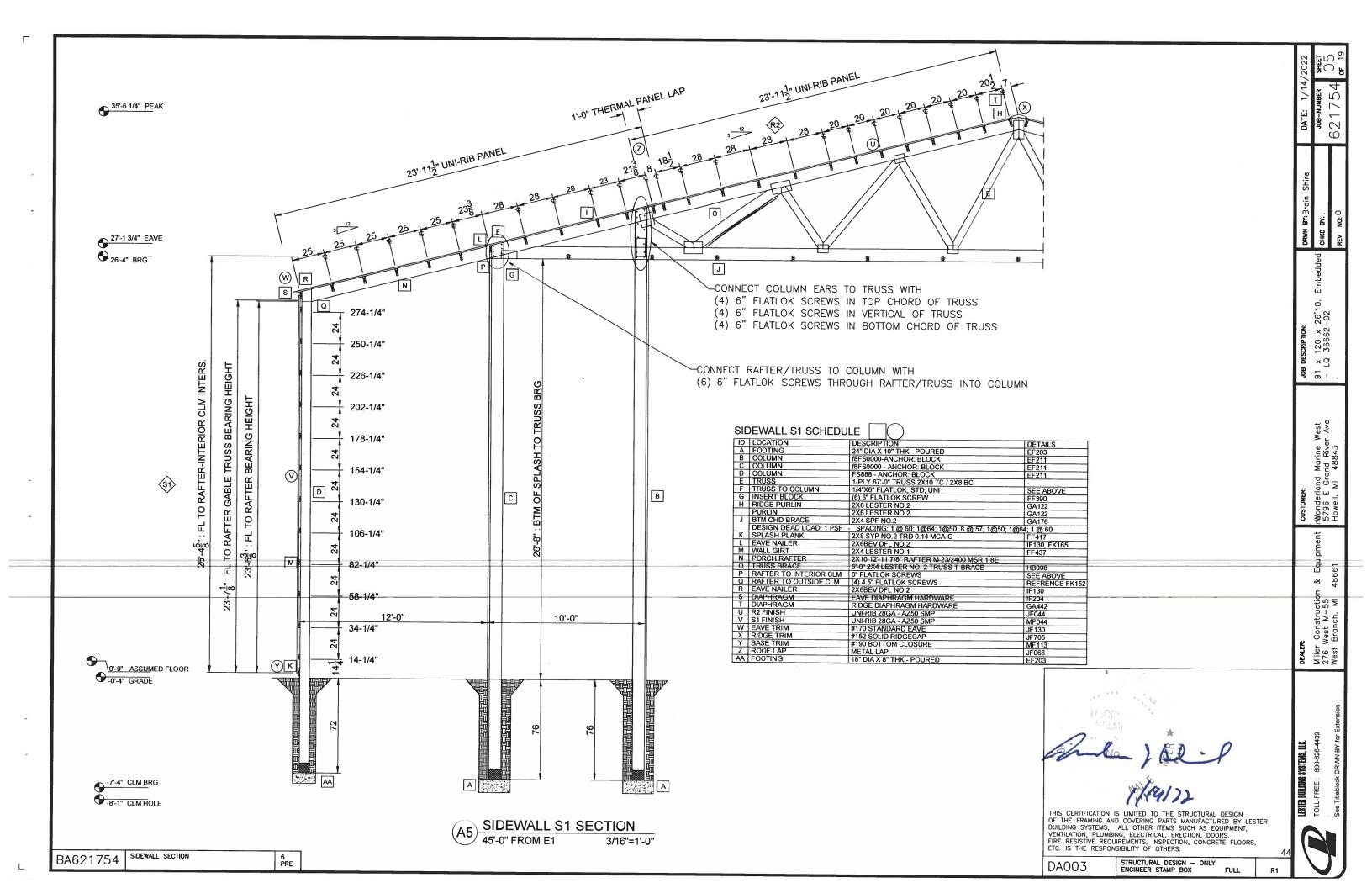
west M-55 Wardh, MI

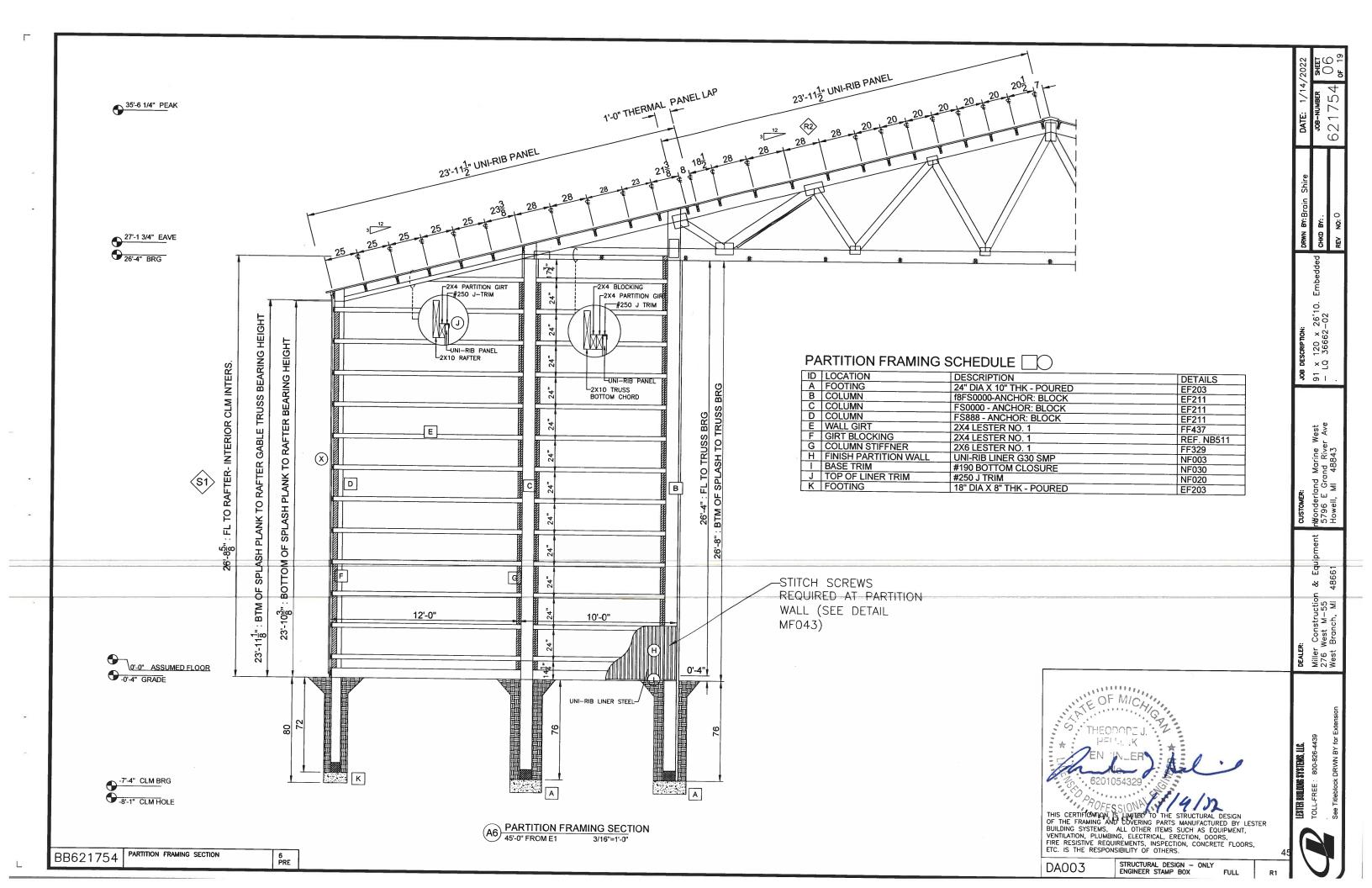
JOB DESCRIPTION: 91 x 120 x 26'10. Embedded - LQ 36662-02

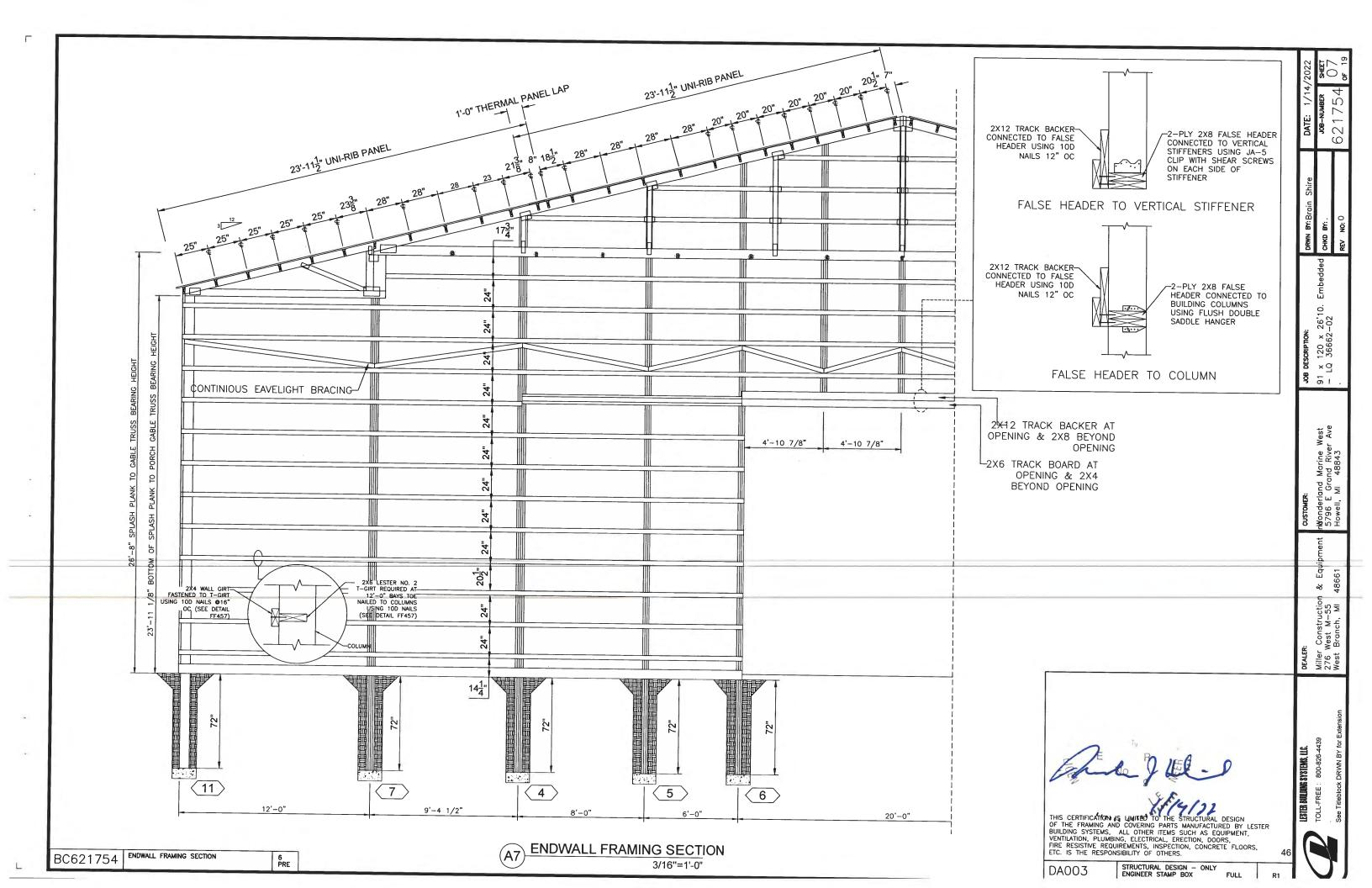
1.600 PRE

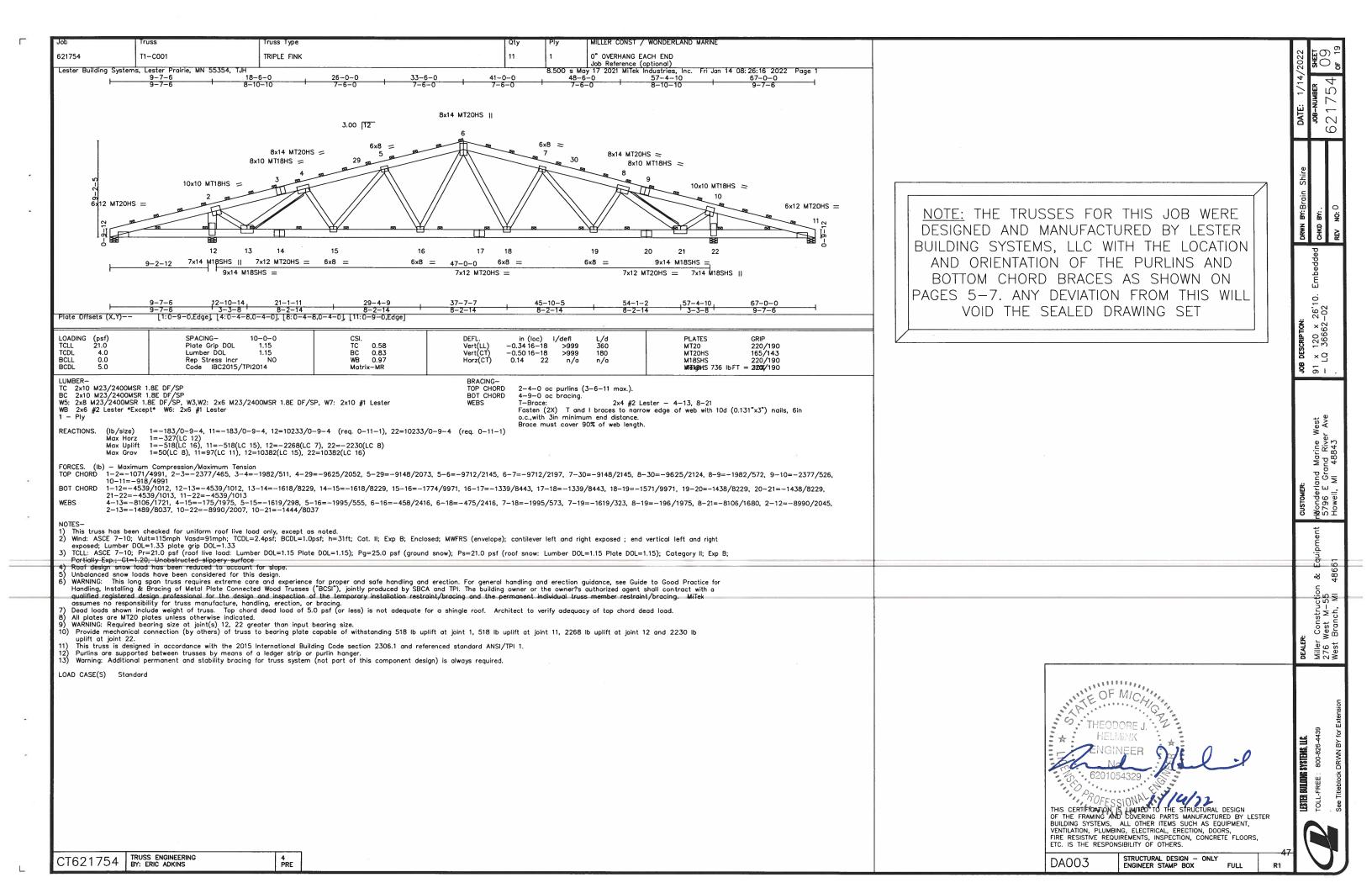


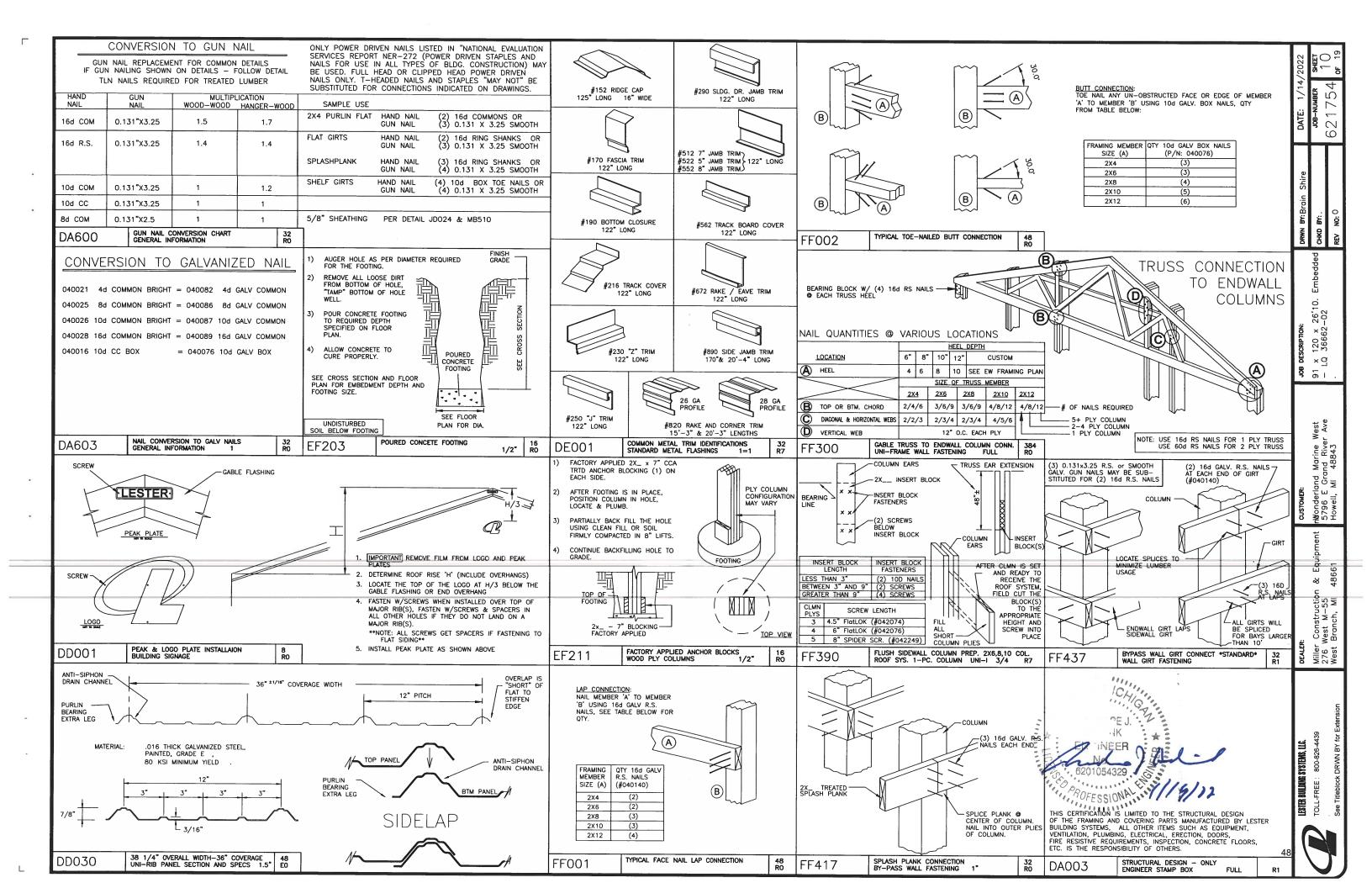


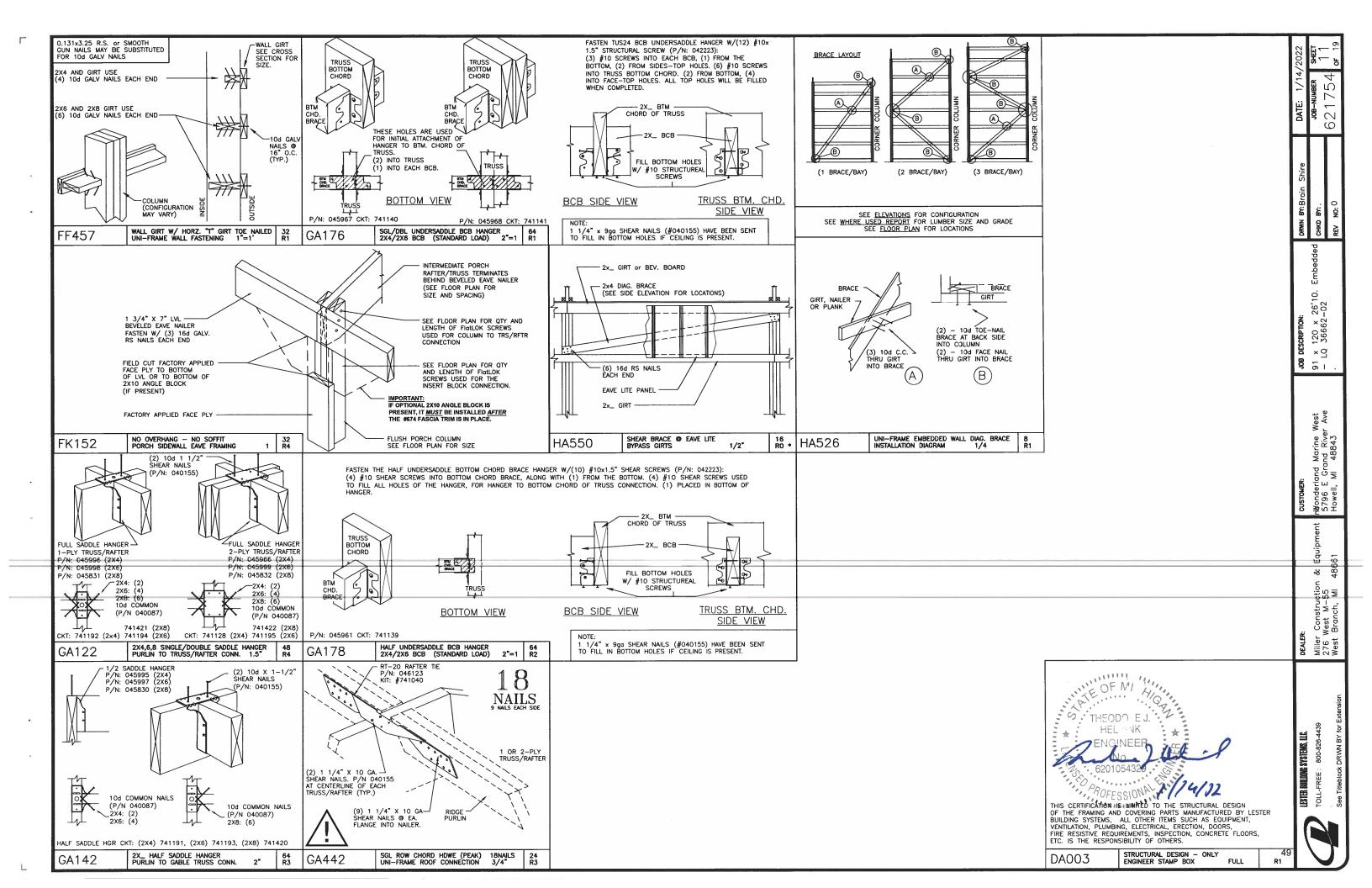


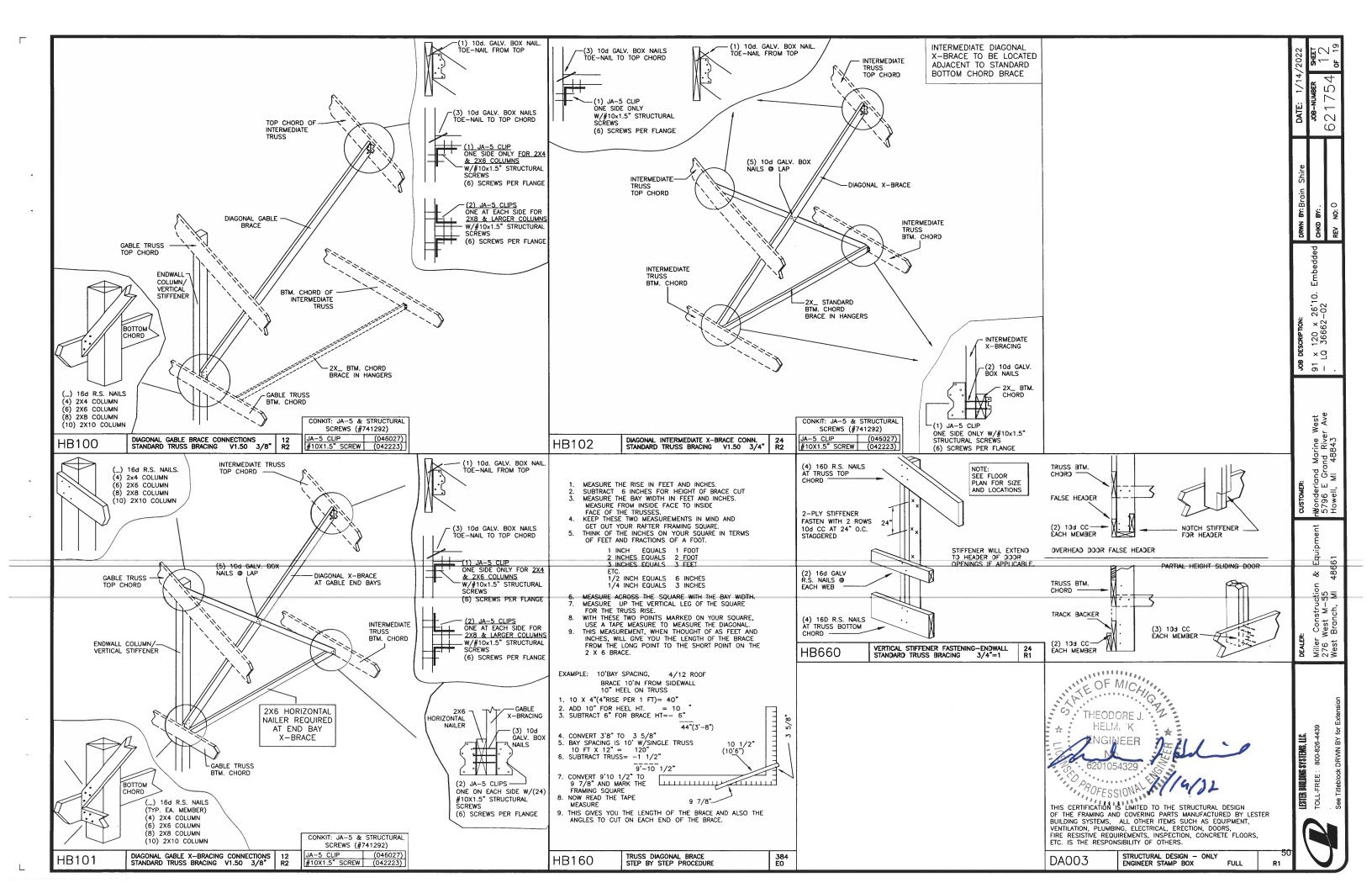


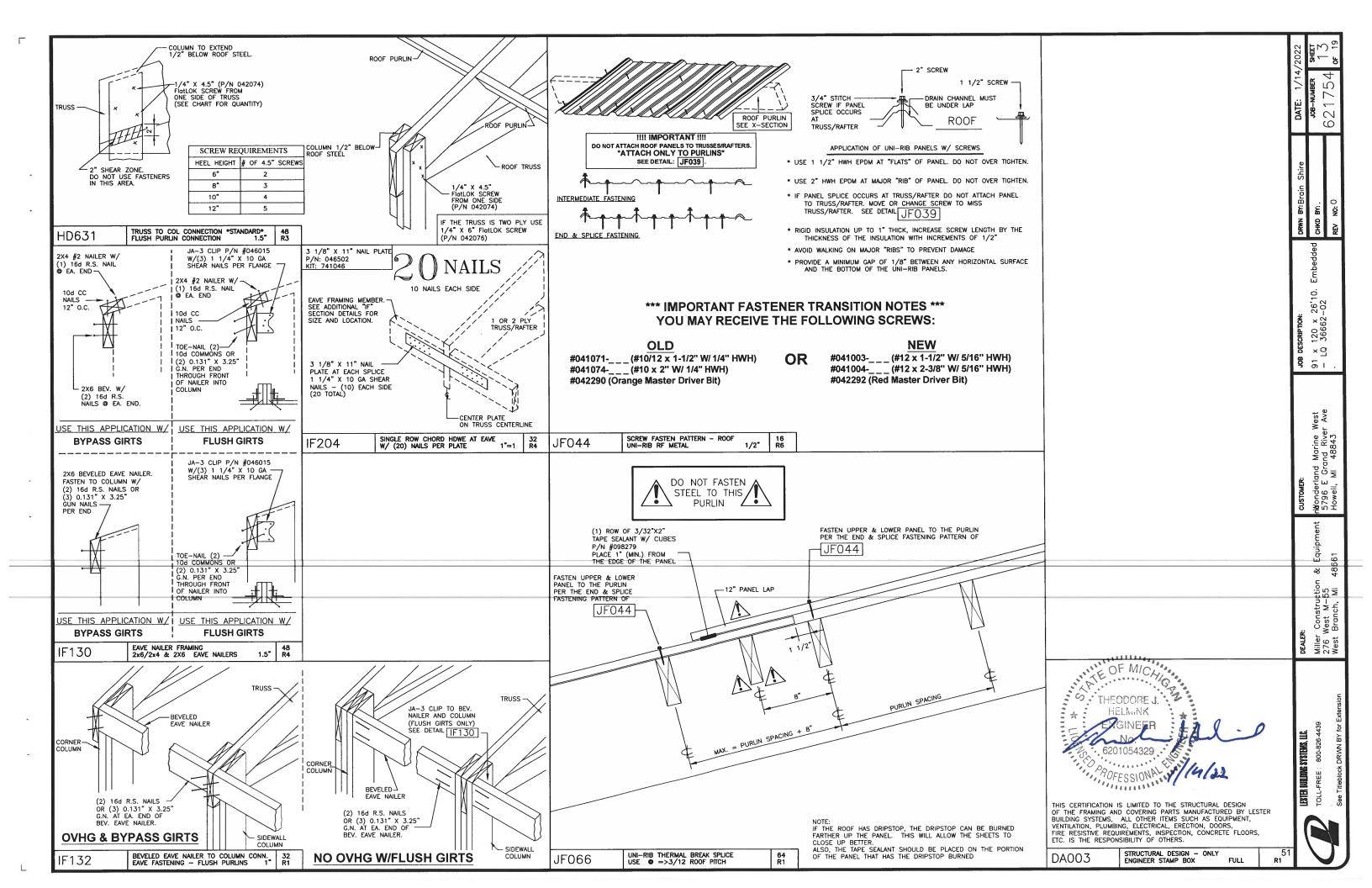


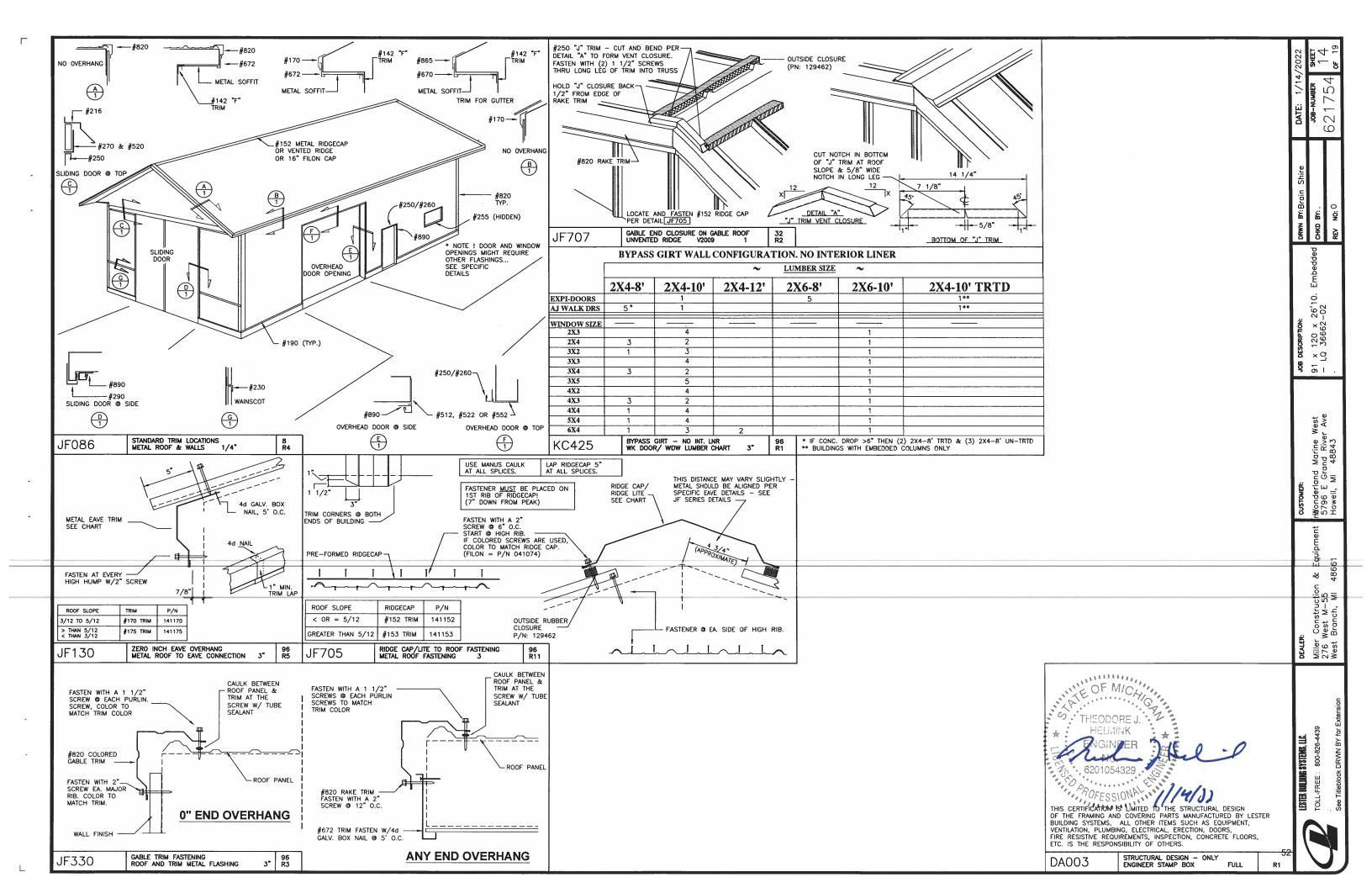


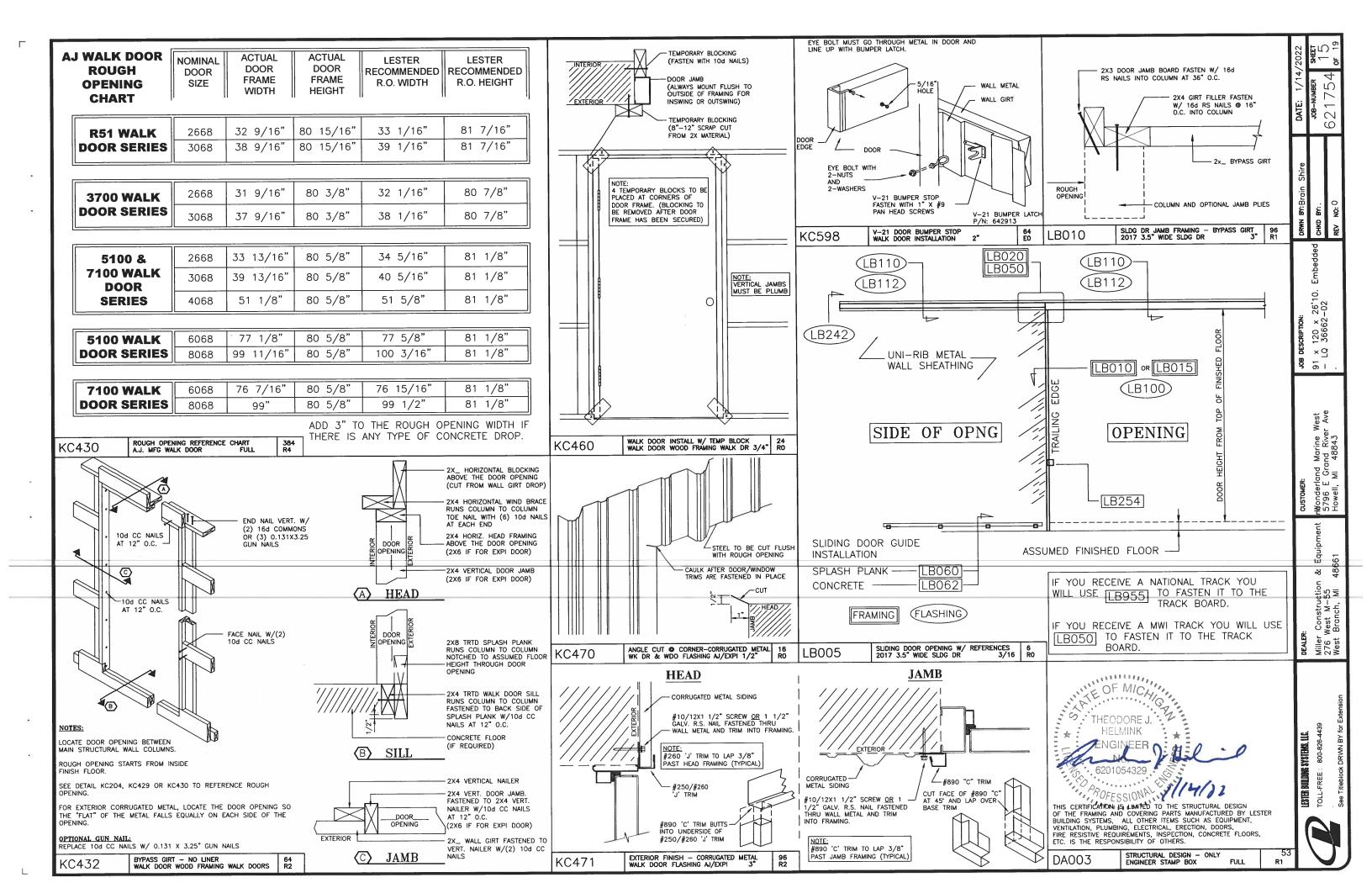


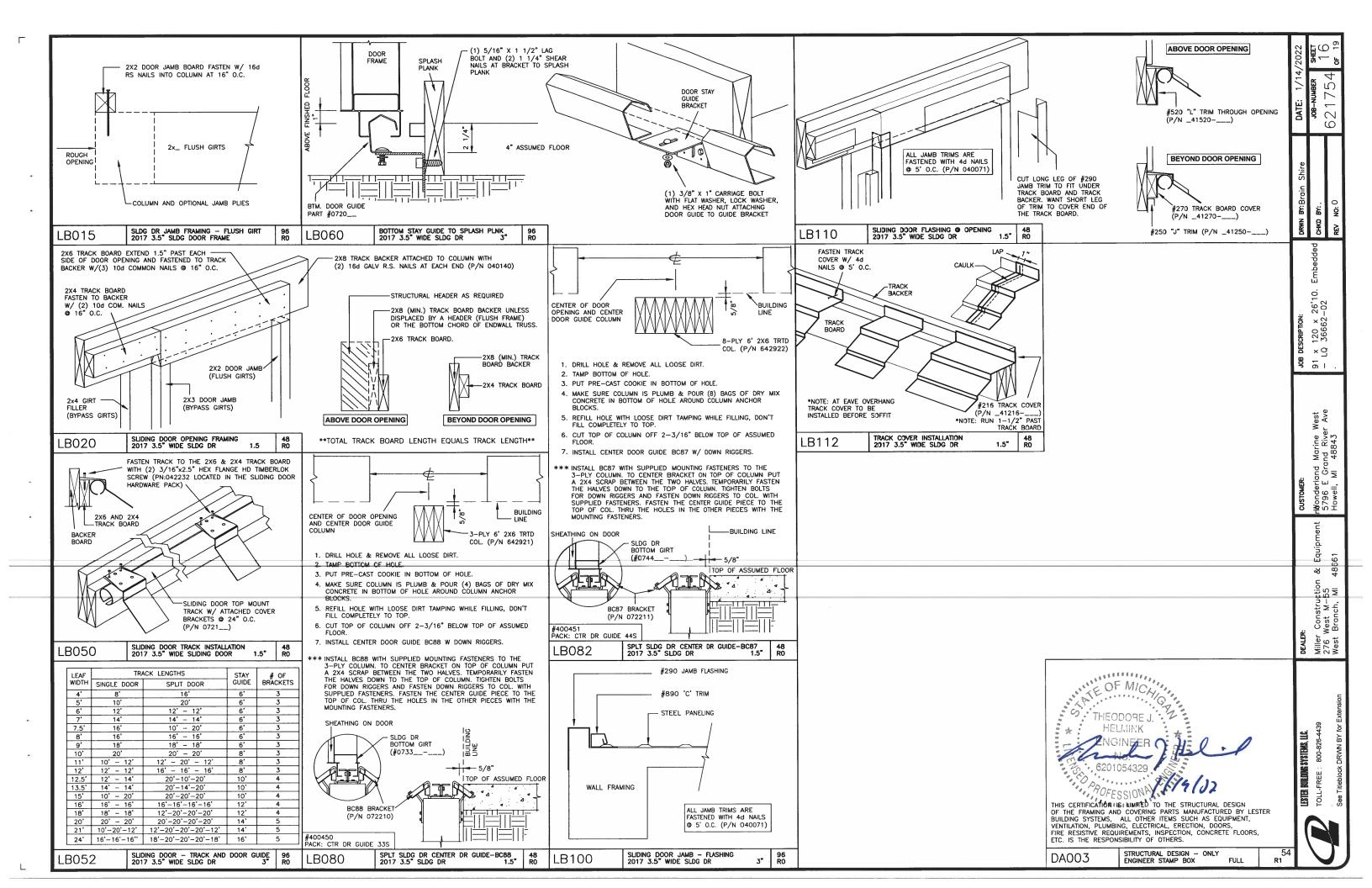


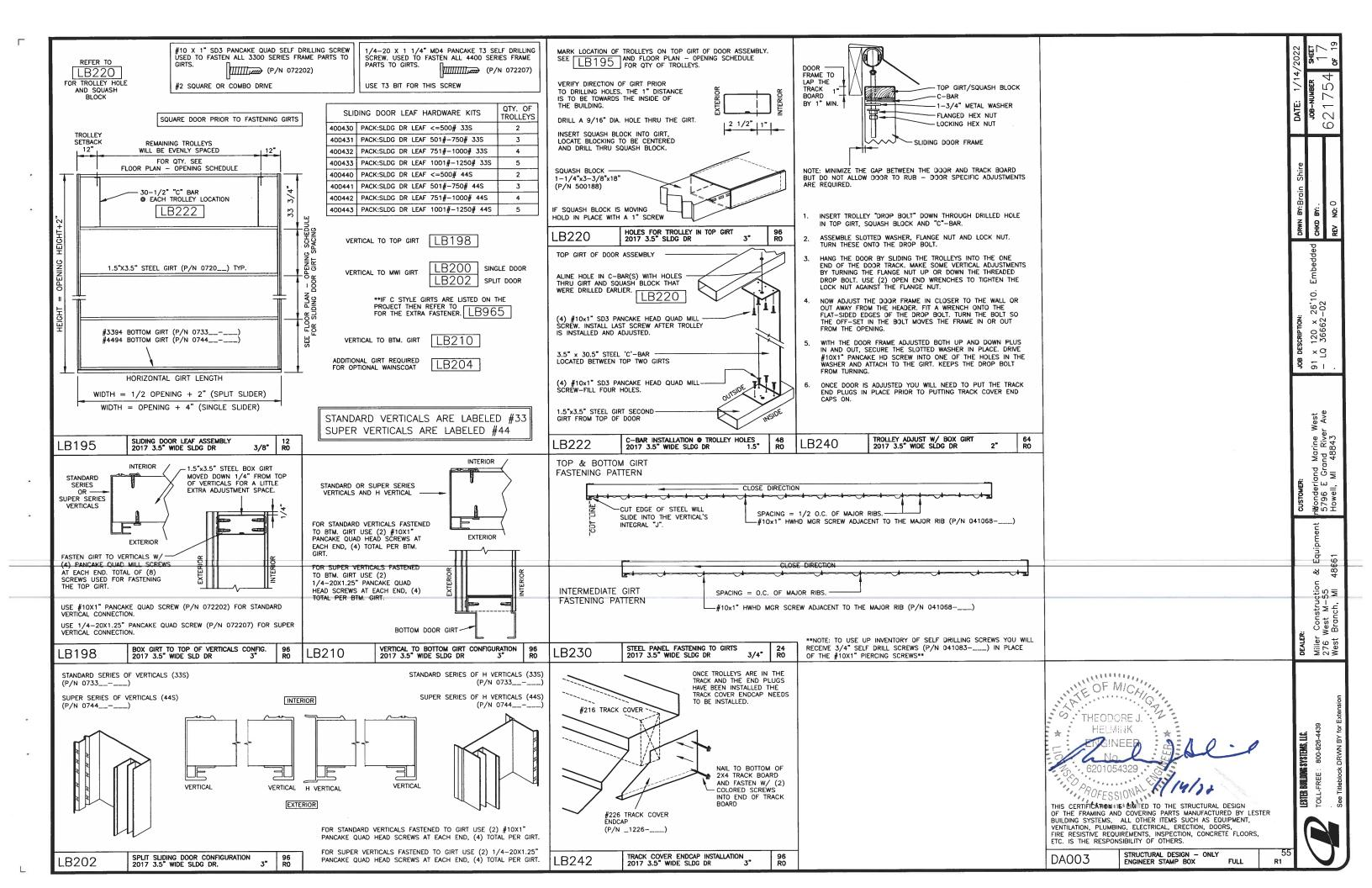


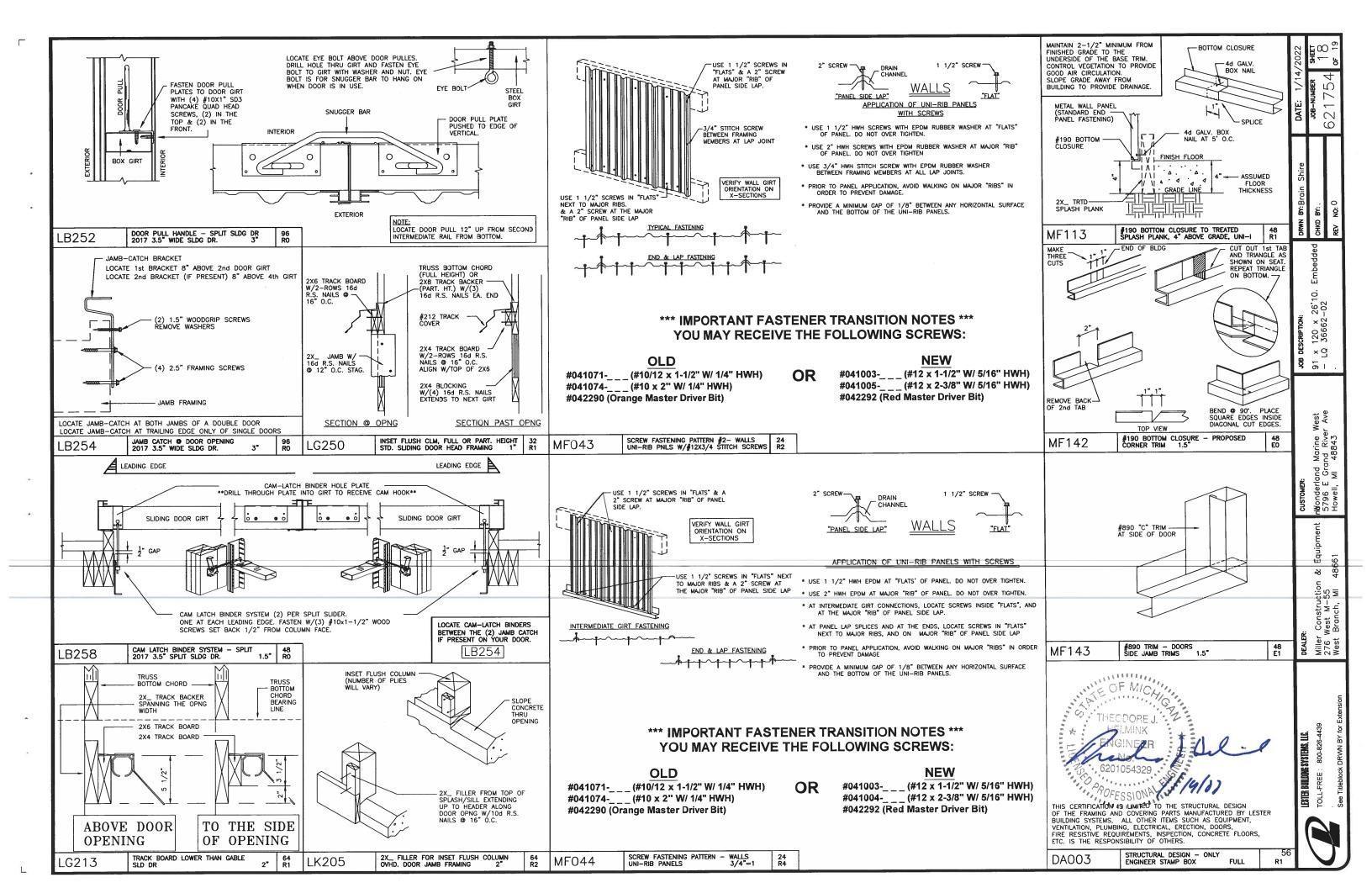


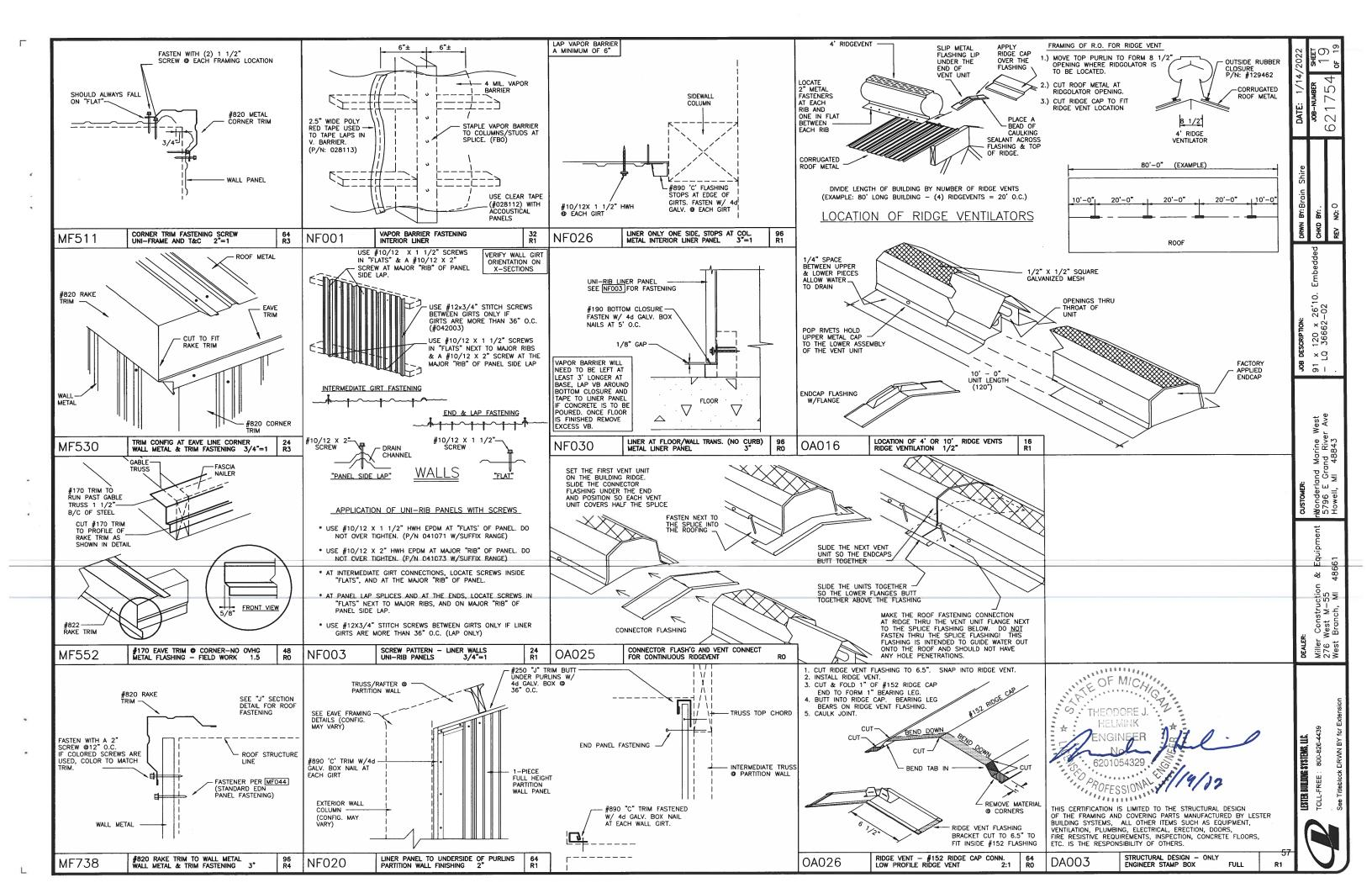












#### Land Use Waiver – PW19-062

Kelly,

Issued 04/29/2019

The Misty Meadow Project was held up by the Township. I missed the summer work schedule in 2919, until September 2019. Fall Rain hit in October. This Permit Expired 4/28/2020.

#### Land Use Waiver P20-043

March 23, 2020, Covid 19 Hit and the State was closed down until June 1, 2020. In July my contractor Steve Basic went into the hospital with State 4 Kidney Failure. He worked when he could. I worked with Steve's Guys through October 2020. Covid 19 still prevalent.

#### Lane Use Waiver

Continued on Project beginning in May 2021. In June it rained 6" in 16 days. In August it rained 5.5", August 12, 2021 we had 4.5" in one day. In September it rained 4.9" in 9 days. In October it rained 5.6" in 19 days. From May until December 2021, it rained over 30". We had to stop November 10, as ground was too muddy. It is time for sand. Sub Grade is OK per Andy Heise from Tetra Tech. October 22, 2021, Brent Lavanway from Boss gave me a go head for the sand.

# Genoa Township



2911 Dorr Road, Brighton, Michigan 48116 Phone: 810-227-5225 Fax: 810.227.3420 www.genoa.org

#### Planning & Zoning

P20-043

Issued: 04/16/2020 Expires: 04/16/2021

#### **Non-Residential Land Use**

#### Site Work

LOCATION	OWNER	APPLICANT
CHILSON RD	GFG INVESTMENT PROPERTIES LLC	BHI Contracting Inc.
4711-20-200-031	15264 BAILEY ST	2365 Forest Hills Drive
Zoning: RR	TAYLOR MI 48180-5177	Lake Orion MI 48359
	Phone:	Phone: (248) 249 7935

Work Description: PRIVATE ROAD construction - incuding grading, site work, storm sewer, landscaping, and private road installation.

#### **PROJECT INFORMATION:**

Construction Value: Total Square Feet: 01

Planning Commission Approval: 03/11/2019 & ZBA Approval: Board Approval: 06/06/2016

05/09/2016

# **Comments/ Conditions:**

FINAL EXTENSION. This project was approved in 2016 and received an amended approval in 2019 for a gravel surface roadway. The project has failed to proceed and is being given this final extension to show progress towards completion. If the project does not proceed meaningfully towards substantial completion by April 18, 2021 additional approvals will be needed by the Township Planning Commission and Township Board.

All conditions of prior approvals and permits remain. No land use permits for homes will be issued until the road, landscaping, storm sewer, and other related improvements are completed. All requirements of construction and site plan approval shall be complied with. The project may be phased as shown on the approved plans. Staff agrees that although different than shown on the approved plans, Phase 1 can include lots 1-5 and phase 2 can include lots 6-9.

Permit Item	Permit Fee	Fee Basis	Item Total
Commercial/Industrial - Non-Residential	Permit Fee	1.00	150.00

Fee Total: \$150.00 Amount Paid: \$150.00

**Balance Due:** \$0.00

Issuance of this permit confirms the applicants certification that all information and data attached to and made part of this permit are true and accurate and to the best of the applicants knowledge and belief. The applicant has certified that the proposed work has been authorized by the owner of record and that the applicant has been authorized by the owner to obtain this permit as the authorized agent. The applicant has agreed to conform to all applicable laws, codes and ordinances of the State of Michigan, Livingston County and Genoa Township. The applicant acknowledges that private covenants and restrictions are potentially enforceable by private parties. This permit authorizes on-site inspections by an official representative of Genoa Charter Township. This permit is valid for a period of 12 months from the date of issue and the applicant agrees that any modifications must be approved by Genoa Township.



Signature:\_

# Site Plan Approval Extension

# GENOA CHARTER TOWNSHIP

2911 Dorr Road, Brighton, Michigan 48116 ph: (810) 227-5225 | fax: (810) 227-3420 | www.genoa.org

PRO	OJECT INFORMATION		
Proj	ject Name: Misty Meadows Private Rd.	Property Address: S. Latson Road	<b>Parcel No.:</b> 11-20-200-030 thru 039
Own	ner Name: GFG Investment Properties	Address: 15264 Bailey, Taylor MI 481	80 <b>Phone:</b> 734-795-0078
Тур	oe of Approval: Site Plan Ext.		
Date	e of PC approval: 05-09-16, amendmen	t 03-11-19 Date of Board App	roval: 06-06-16
LEG	GISLATIVE APPROVAL RECORD		
<u>Orig</u>	ginal Approval: Type: Site Plan	Date of PC Approval: 05-09-	16 original, 03-11-19 amendment
<u>Date</u>	e of Board Approval: 06/06/16	Valid Period for Orig	ginal Approval: 12 Months
Exte	ension Approval: (if applicable)		
Date	e Written Application for a PC Extension is I	Filed: amendment for gravel 1/23/19	
Date	e PC Authorized Extension: via amendment	3/11/19 Valid Through: 3/11/2	20
Date	e Board Authorized Extension: na	Have there been prior PC/Board Exten	sions? 🔲 no 🗀 yes
ADN	MINISTRATIVE APPROVAL RECO	<u>PRD</u>	
#1.	Date written application for an extension	n is filed: March 10, 2020	
	Approval: there have been no change	es to the Zoning Ordinance that would	affect the site plan.
		rch 11, 2021 provided actual physical c ningfully toward completion within the	
	affect the site plan therefore the Plan impact assessment and special use, i	uired because there have been changes to nning Commission for the site plan, and f applicable, should determine if an ext d for approval to comply with the new of	I the Township Board for the ension should be granted or if an
	Signature: Kelley faul farles	<u></u>	Date: 04/01/2020
#2.	Date written application for an extension	ı is filed:	
		es to the Zoning Ordinance that would	•
	affect the site plan therefore the Plan	uired because there have been changes to nning Commission for the site plan, and f applicable, should determine if an ext	the Township Board for the

amended site plan must be submitted for approval to comply with the new ordinance amendments.

Date:\_

Kelly: On September 4, 2019, Tina sent me a text message saying it was ok to go ahead with the sand and gravel for the road in the Misty Meadow Development. The permit extension was good until April 2020. This gave me 4 months in winter and 1 month to 6 weeks for Frost Laws.

In December 2019, at the Township Hall, you gave me the permit stating such and you also told me that Township attorney told you that the Township had no authority to hold up this development, because a gravel road is suitable and allowed in Livingston County. Phase one of this project would be complete, if this road was not held up by the Township Board in February of 2019.

Due to this process, I incurred an additional \$1,200 in permit fees, \$500.00 in plan change fees and Thousands in additional Taxes.

Because I lost this opportunity in 2019, I would like the Township to extend my permit to the end of 2020. Taxes are paid, Boss Engineering is Paid and BHI Contracting is Paid. Soil Erosion permits are up to date and paid. All other permits are paid and valid. Livingston County Road Commission and Tetra Tech.

I will appreciate any assistance you can offer at this time.

Sincerely.

Guy F Genzel

GFG Investment Properties, LLC

# Planning Commission Meeting March 11, 2019 Approved Minutes

- The table of prohibited uses will be eliminated and replaced with selected and restricted permitted uses from the Office Service and Industrial zoning districts.
- The sign proposed at 8 feet high is allowed due to its consistency with other signs on Grand River Avenue and there are multiple businesses on this site located a considerable distance from Grand River.
- Approval of the deviation of one-acre minimum lot size due to the availability of shared municipal water for all three parcels.

### The motion carried unanimously.

**Moved** by Commissioner Grajek, seconded by Commissioner Rickard, to recommend to the Township Board approval of the Impact Assessment dated January 2019. **The motion carried unanimously.** 

**Moved** by Commissioner Mortensen, seconded by Commissioner Dhaenens, to recommend to the Township Board approval of the Conceptual Plan dated February 22, 2019 for the Birkenstock property, subject to the following:

- The building materials and the rendering of the existing building are acceptable and the samples will become Township property.
- The petitioner is encouraged to retain and/or relocate to the extent possible any healthy and mature trees.
- The wall requirements for the Buffer Zone "B" plantings as depicted will remain.
- The sign proposed at 8 feet high is allowed due to its consistency with other signs on Grand River Avenue and there are multiple businesses on this site located a considerable distance from Grand River. The existing pole sign shall be removed.
- Details of the electronic messaging will be provided at the final PUD plan
- The requirements of the Township engineer in his letter dated March 1 shall be addressed.

The motion carried unanimously.

**OPEN PUBLIC HEARING #3...** Review of a site plan amendment for a proposed private road project known as "Misty Meadows" located on a vacant property to a previously approved project known as "Misty Meadows Private Road".

A. Disposition of Site Plan Amendment (1-25-19)

Mr. Keith Genzel and Mr. Guy Genzel were present.

Mr. Borden stated the Township's private road standards permit this road to be gravel.

Planning Commission Meeting March 11, 2019 Approved Minutes

Mr. Markstrom stated the proposal is acceptable and allowed by Township ordinance.

Commissioner Mortensen is concerned that the owners of the two lots that have already been sold were expecting a paved road and now it will be gravel. He would like letters from these two owners stating they are agreeable to the road being gravel. The applicant advised he will provide these letters.

The call to the public was made at 8:59 pm with no response.

**Moved** by Commissioner Mortensen, seconded by Commissioner Dhaenens, to approve the Site Plan Amendment dated January 25, 2019 for Misty Meadows to permit the asphalt private road to be replaced with gravel as shown on the site plan, subject to letters being provided to Township staff from lot owners within the subdivision agreeing to the change from asphalt to gravel. **The motion carried (Dhaenens - yes; Brown - yes; McCreary - yes; Mortensen - yes; Rickard - No; Grajek - yes)**.

**OPEN PUBLIC HEARING #4...** Review of sketch plan application and sketch plan for a proposed 8,142 sq. ft. addition for Michigan Rod Products located at 1326 Grand Oak Drive. The request is petitioned by Asselin, McLane Architectural Group, LLC.

A. Disposition of Sketch Plan (2-20-19)

Mr. John Asselin, the architect, Mr. Tim Brown of Michigan Rod Products, and Mr. Kevin Johnson, the engineer, were present.

Mr. Asselin stated they are requesting a less than five percent addition to an existing building. Mr. Brown stated they have more work because one of their major competitors has gone out of business.

Mr. Borden reviewed his letter dated March 6, 2019. They have met all of his prior requirements; however, he made the following suggestions:

- The applicant should be required to update the parking calculations on Sheet C101 to include the proposed building addition.
- The applicant should inform the Township of the any increase in employees anticipated in conjunction with the proposed building addition. This may (or may not) impact the land-banked parking plan approved in 2016.
- If the landscape plan approved in 2016 was not fully implemented or if landscaping has died since planting, the applicant should be required to make improvements accordingly.
- If new lighting is proposed with the building addition, details must be provided.

Ayes – Ledford, Smith, Hunt, Rowell, Mortensen, Skolarus and McCririe. Nays – None. Absent – None.

6. Consideration of a request to approve the Environmental Impact Assessment (5-19-16) corresponding to a site plan for the proposed Misty Meadows Drive private road located on the west side of S. Latson Road, south of Crooked Lake Road. The private road will serve 9 lots. The request is petitioned by GFG Investments Properties.

Moved by Skolarus and supported by Smith to approve the environmental impact assessment for Misty Meadows Drive private road with the following conditions: The private road maintenance agreement shall be approved by the township attorney; the applicant shall comply with the private road construction process as described in the May 17, 2016 memo from the Township Engineer. The motion carried unanimously.

7. Consider request to approve a Resolution of Intent calling a public hearing regarding the creation of a Local Development Finance Authority in the Latson Interchange area.

Moved by Smith and supported by Ledford to approve the Resolution of Intent setting the public hearing for Monday, July 18, 2016 at 6:30 p.m. at the Genoa Charter Township Hall regarding the creation of a Local Development Finance Authority as requested. The motion carried by roll call vote as follows: Ayes – Ledford, Smith, Hunt, Rowell, Mortensen, Skolarus and McCririe. Nays – None. Absent – None.

8. Consider request to approve a SMART Zone application to the Michigan Economic Development Corporation for the Latson Interchange Area.

Moved by Hunt and supported by Skolarus to table until the next regular meeting of the board on June 20, 2016. The motion carried unanimously.

9. Consider going into closed session to discuss pending litigation pursuant to MCL  $15.268 \$ 8 (e).

Moved by Skolarus and supported by Rowell to move to closed session at 7:01 p.m. as requested. The motion carried by roll call vote as follows: Ayes – Ledford, Smith, Hunt, Rowell, Mortensen, Skolarus and McCririe. Nays – None. Absent – None.

The closed session was adjourned at the board returned to the open meeting at 7:15.

- Correspondence regarding the 97 acre Herbst Farm was discussed with no action taken by the board.
- St. George Lutheran Church approved the sale of cemetery lots to the township



February 8, 2022

Ms. Kelly Van Marter Genoa Township 2911 Dorr Road Brighton, MI 48116

**Re:** Misty Meadows Permit Extension

Site Plan Review No. 1

Dear Ms. Van Marter:

Tetra Tech conducted a review of the proposed land use permit extension for Misty Meadows. The Petitioner is proposing no change to the plans and needs an extension to the original land use permit to finish building the proposed private road. Since there is no change proposed to the site plan, we have no objection to the requested permit extension.

The Petitioner will need to provide a schedule for completing the road construction. Due to delays in the project, Tetra Tech will need additional escrow for the final road inspections.

Please call or email if you have any questions.

Sincerely,

Gary J. Markstrom, P.E.

Vice President

Shelby Byrne
Drainet Engine

From: Rick Boisvert

To: Kelly VanMarter; Amy Ruthig

Subject: Plan Reviews

Date: Wednesday, February 9, 2022 1:06:15 PM

Attachments: 320 S. Hughes Rd. Lake Chemung Outdoor Resort Pavilion, (SP) 02072022.pdf 5796 E. Grand River - Wonderland Marine Storage Bldg (SP) 02072022.docx.pdf


Kelly and Amy,

See attached review letters. I also have no objection to the Misty Meadows extension Cordially,

Rick Boisvert, FM, CFPS Fire Marshal Brighton Area Fire Authority 615 W. Grand River Brighton, MI 48116 0:(810)229-6640 D:(810)299-0033

F: (810)229-1619 C: (248)762-7929

rboisvert@brightonareafire.com



# GENOA CHARTER TOWNSHIP PLANNING COMMISSION PUBLIC HEARING JANUARY 10, 2022 6:30 P.M. MINUTES

<u>CALL TO ORDER:</u> Chairman Grajek called the meeting of the Genoa Charter Township Planning Commission to order at 6:30 p.m. Present were Chris Grajek, Jim Mortensen, Marianne McCreary, Eric Rauch, Glynis McBain, Jeff Dhaenens, and Tim Chouinard. Also present was Kelly VanMarter, Community Development Director/Asst. Township Manager.

<u>PLEDGE OF ALLEGIANCE:</u> The pledge of allegiance was recited.

#### **ELECTION OF OFFICERS:**

**Moved** by Commissioner Mortensen, seconded by Commissioner Dhaenens, to nominate Commissioner Grajek for Chairman, Commissioner Rauch for Vice Chairman, and Commissioner McCreary for Secretary. **The motion carried unanimously.** 

#### **APPROVAL OF AGENDA:**

**Moved** by Commissioner Dhaenens, seconded by Commissioner Mortensen, to approve the agenda as presented. **The motion carried unanimously.** 

**DECLARATION OF CONFLICT OF INTEREST: None** 

CALL TO THE PUBLIC: The call to the public was made at 6:33 pm with no response.

**OPEN PUBLIC HEARING # 1...**Review of Master Plan public input summary and future land use.

Ms. Sri Komaragiri and Mr. Matt Wojciechowski of Giffels Webster were present.

Ms. Komaragiri provided a summary of the results of the Master Plan Open House as well as public input received online. The sections where input was received were community character, gateways, transportation connectivity, housing, Grand River corridor, future land use map, and goals and objectives. There were 40 participants at the open house. The project was viewed by 285 people on line and 17 responses were received.

Mr. Wojciechowski discussed their proposed changes to the Future Land Use Map, which would mainly include the Grand River Corridor. They are suggesting to divide it into three sections, each with different types of permitted uses. They are Grand River East (Chilson Road to Grand

Oaks Drive), Grand River Center (Grand Oaks Drive to Gray Road), and Grand River West (Gray Road to S. Hacker Road).

The Planning Commission discussed high-density housing and office uses along Grand River Avenue, renaming the "Mixed Use Town Center" zoning to "Mixed Use Commercial" and relocating it to the Grand River Center area, and the areas and use details of the three proposed districts for the Grand River Corridor, including decreasing it to two districts.

The call to the public was made at 7:11 p.m.

Mr. Craig Lesley of 5680 Griffith Drive stated he is the Chairman of his homeowner's association and is a past Chairman of the Genoa Township Planning Commission. He questioned if the input from the public regarding the Master Plan would have been different if the proposed asphalt plant would have been known at that time. He provided data regarding asphalt plants to the Planning Commission.

Mr. John Palmer of 560 Black Oaks Trail stated the proposed asphalt plant could destroy the Grand River Corridor idea discussed this evening.

Mr. Michael Suciu of 1071 Sunrise Park moved to Livingston County for the rural atmosphere. He does not want to live near an asphalt plant.

Mr. Raghuveer Kodoboyana of 4316 Crooked Lake Road stated that the asphalt plant will smell and that will cause people to not go to any restaurants. The plant would cause pollution and traffic.

Mr. Jeff Brough of 1535 Westwood Drive agrees with what the other residents have said. He questioned the types of high-industrial uses that would be allowed in the current industrial zoning and will any of this change with the new Master Plan. He also asked if the Planning Commission reviewed the rezoning for the asphalt plant as thoroughly as they did the recent applications for the Padre Pio and Equestrian Center sites. He would like meetings to be held virtually for people who cannot attend.

The call to the public was closed at 7:30 pm.

Ms. VanMarter stated that Genoa Township has one industrial zoning district with different uses being permitted and others requiring a Special Land Use. That is a change that can be made by the Planning Commission and Township Board.

Commissioner Rauch suggested decreasing the number of Master Plan districts in the Township, which would allow for them to be less specific. The Commissioners, Ms. Komaragiri, Mr. Wojciechowski and Ms. VanMarter agreed.

Each of the Commissioners participated in a survey regarding details of the Grand River Corridor.

Ms. VanMarter stated that the Livingston County Drain Commissioner recently updated their design standards with regard to soil types so she would like that information included in the Township's updated Master Plan.

She would also like the Master Plan to provide more details regarding special land uses allowed in the agricultural and country estates zoning districts.

Chairman Grajek referred to the changes with office uses since the COVID pandemic began in 2020, noting that many employees will continue to work from home. Ms. Komaragiri and Mr. Wojciechowski stated there are trends starting due to this and agreed they are important to consider when updating the Master Plan.

Ms. Komaragiri advised they will return to the Planning Commission in March with specific recommendations for the Future Lane Use map, land use designations, the Grand River Corridor, and the goals and objectives based on the discussions this evening.

#### ADMINISTRATIVE BUSINESS

#### **Staff Report**

Ms. VanMarter stated there will be two items on the February 14 meeting agenda.

#### **Annual Report**

The Annual Report was included in this evening's packet.

## Approval of the December 13, 2021 Planning Commission meeting minutes

Needed changes were noted.

**Moved** by Commissioner McCreary, seconded by Commissioner Mortensen, to approve the minutes of the December 13, 2021 Planning Commission Meeting as corrected. **The motion carried unanimously.** 

#### **Member Discussion**

There were no items to discuss this evening.

# Adjournment

**Moved** by Commissioner Dhaenens, seconded by Commissioner Mortensen, to adjourn the meeting at 8:46 pm. **The motion carried unanimously.** 

Respectfully Submitted,

Patty Thomas, Recording Secretary

